

## COSTA RICA Earthquakes and Hurricanes RISK PROFILE

#### What is a country disaster risk profile?

An estimation of the potential economic losses to property caused by adverse natural hazards.

Country Disaster Risk Profile

**Applications** 

Develop key baseline data

> Evaluate impact of disasters

> Promote and inform risk reduction

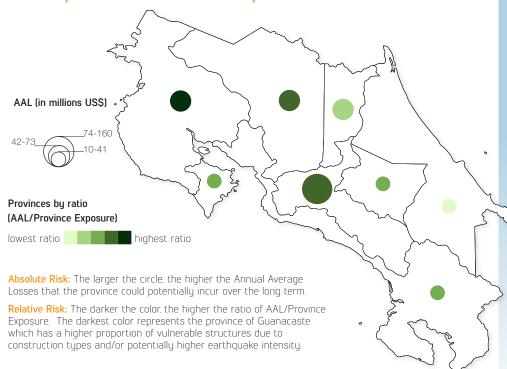
> Inform disaster risk financing

#### Country At-A-Glance

GDP US\$ | Population | Total Building Exposure US\$ (Replacement Value) 49.6 billion | 4.9 million | 80.1 billion



#### Two representations of earthquake risk







The earthquake risk in Costa Rica is more significant than the hurricane risk.

Annual Average Loss
(AAL) from earthquakes is
US\$ 407.5M (0.82%
of GDP) and from
hurricanes is US\$ 0.25M
(0.001% of GDP).

The Probable Maximum Loss for earthquakes (250 year return period) is **US\$ 9.7B (20% of GDP)**and for hurricanes (250 year return period) is **US\$ 22.6M (0.05% of GDP)**.

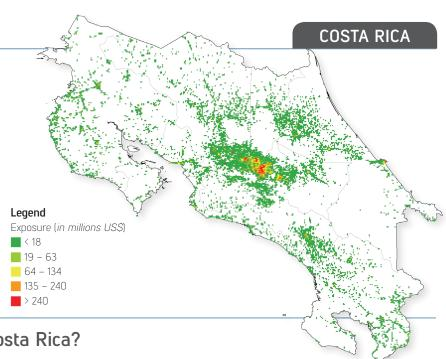
Single-family, residential houses constructed with reinforced masonry bearing walls are the buildings most vulnerable to earthquakes, accounting for over 70% of AAL.

# COUNTRYDISASTER RISK PROFILES What is at risk in Costa Rica?

Economic assets such as residential and non-residential buildings are at risk. These assets that are exposed to natural disasters are referred to as a countru's **Building** 

#### Exposure.

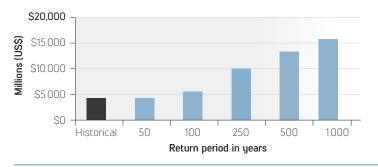
The map illustrates the value and distribution of residential and non-residential buildings in Costa Rica at risk from earthquakes and hurricanes.



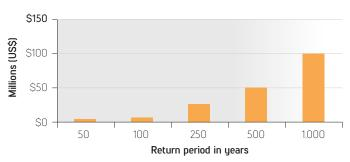
#### What are the potential losses in Costa Rica?

These charts show the estimated potential future losses to Costa Rica that could be caused by earthquakes and hurricanes that could occur within a given return period. In 1910, a magnitude 6.5 earthquake struck Costa Rica. If this historical event were to happen in 2015, it would cause losses of US\$ 3.800M, amounting to 8% of GDP.

#### Estimated Losses Due to EARTHQUAKES

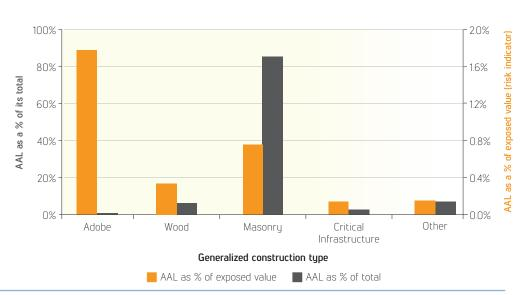


#### Estimated Losses Due to HURRICANES



### How can earthquake risk be reduced?

Masonry structures are the most prevalent building types in Costa Rica, accounting for over 80% of AAL. Adobe structures, however, are the riskiest construction types.



To learn more, visit: collaboration.worldbank.org/groups/cdrp or email cdrp@worldbank.org



















© 2016 International Bank for Reconstruction and Development / The World Bank 1818 H Street NW Washington DC 20433 Telephone: 202–473–1000 Internet: www.worldbank.org

This work is a product of the staff of The World Bank with external contributions. The findings, interpretations, and conclusions expressed in this work do not necessarily reflect the views of The World Bank, its Board of Executive Directors, or the governments they represent.

The World Bank does not guarantee the accuracy of the data included in this work. The boundaries, colors, denominations, and other information shown on any map in this work do not imply any judgment on the part of The World Bank concerning the legal status of any territory or the endorsement or acceptance of such boundaries.

#### Rights and Permissions

The material in this work is subject to copyright. Because The World Bank encourages dissemination of its knowledge, this work may be reproduced, in whole or in part, for noncommercial purposes as long as full attribution to this work is given.

Any queries on rights and licenses, including subsidiary rights, should be addressed to World Bank Publications, The World Bank Group, 1818 H Street NW, Washington, DC 20433, USA; fax: 202-522-2625; e-mail: pubrights@worldbank.org.