Building Data Foundations for Smarter Cities

City Planning Labs: Case of Indonesia

Gayatri Singh, Senior Urban Specialist, World Bank



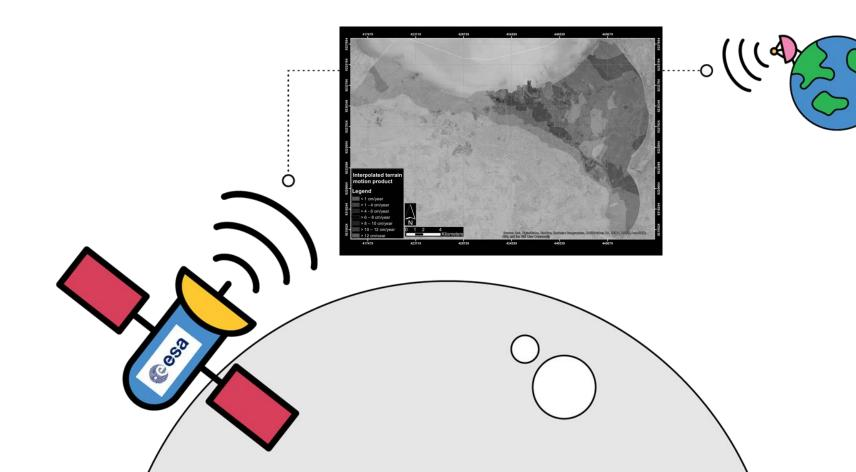


9th Asia Smart City Conference, January 2021



Apps, apps... everywhere

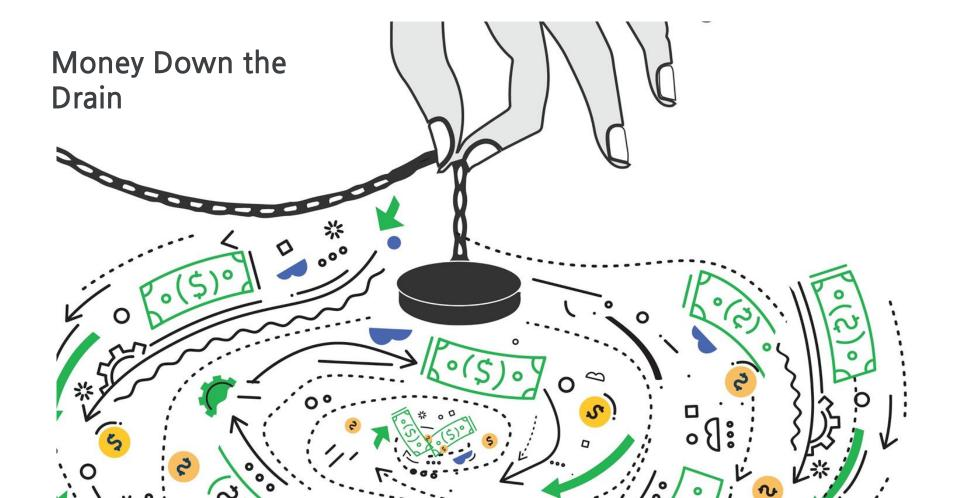





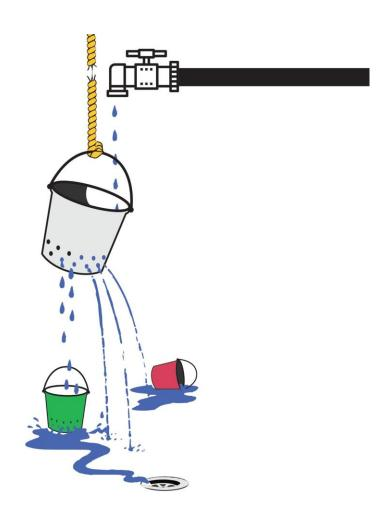




This is it, Smythe -- the Tomb of the Lost Unshared Data! ...

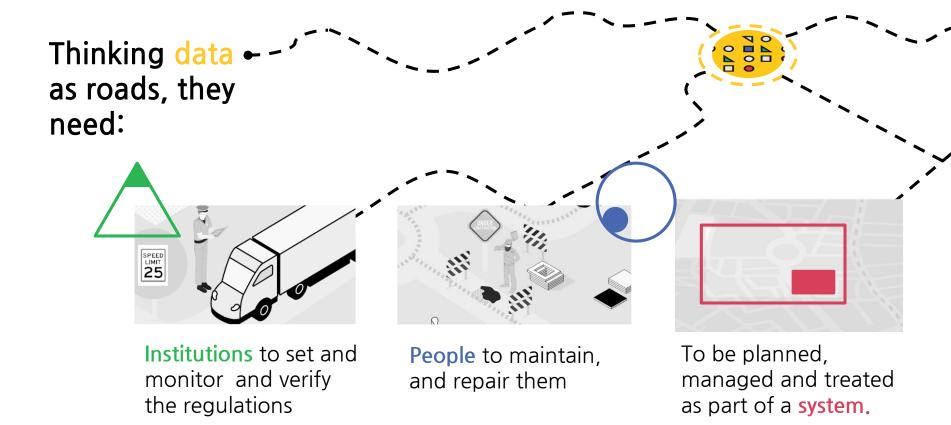






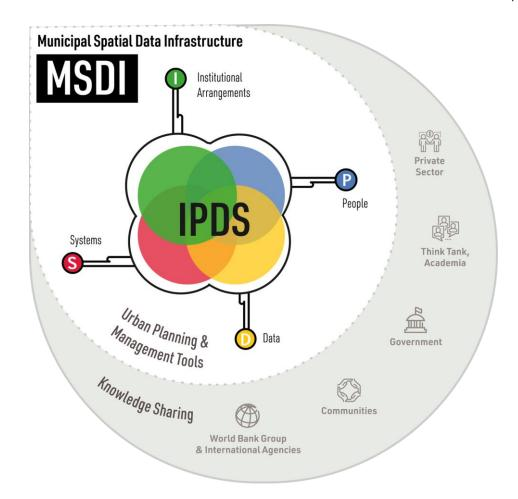
Data as infrastructure



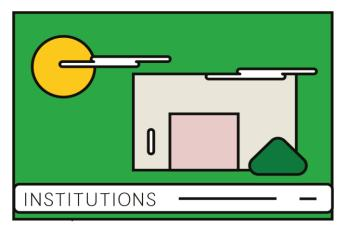


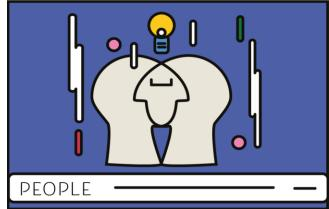
Municipal Spatial Data Infrastructure: an ecosystem approach.

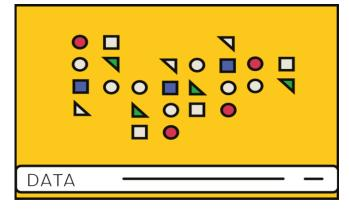


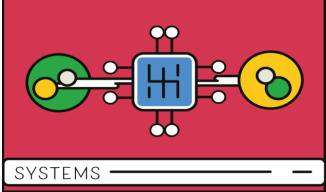


Four Pillars Toolkits



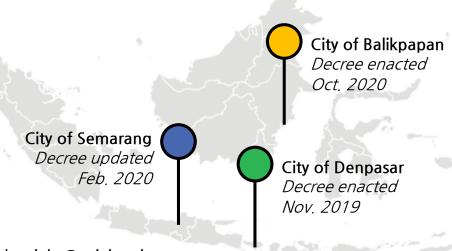




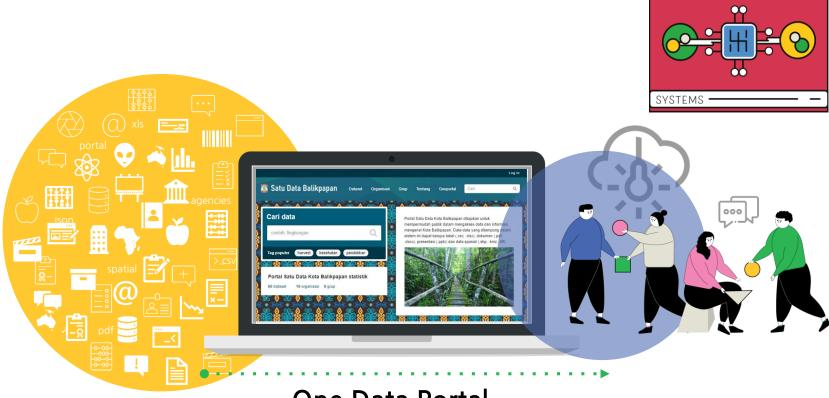


"Institutional arrangements are the fuel that geopower cities"





CPL partnered with 3 cities in Indonesia to enact Perwalis that strengthen their spatial data infrastructure.



One Data Portal



The Geoportal is Integrated with Analytical Tools



3 tools developed and tested under CPL

Collaboration is the cornerstone of **MSDI**. It is the fuel that will power the geo-data revolution in the post-Covid-19 era

