REGIA – One Map Tool for Publication and Use of Cadastres and Registers Data

LITHUANIA



ASSUMPTIONS

- Different institutions have huge amount of data which is difficult to find and process
- Data must be up-to-date and reliable
- Information required for decision making is received having integrated a lot of data
- Information must be visual, simple and logical

REGIONAL GEO-INFORMATION ENVIRONMENT SERVICE

- REGIA or regional geo-information environment service is a powerful and handy tool specifically developed for local authorities: their people, civil servants and therein operating businesses
- Purpose of REGIA is to create favourable conditions for geography-based decision-making and to facilitate the exchange of information



REGIA OPERATIONAL SCHEME



Working in the service environment, the REGIA users can:

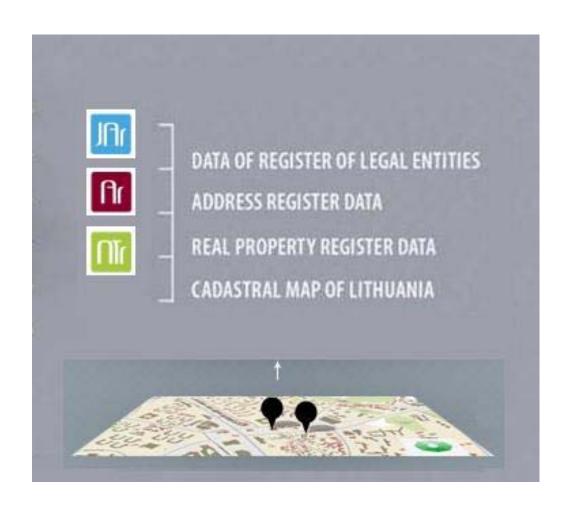
- create and manage their own data layers
- store and manage information or documents
- decide whether his data layer is publicly visible & who is entitled to use it
- services in the review mode are publicly accessible

CLOUD PRINCIPLE



- All information created by a user, data recorded, uploaded documents are accumulated and stored in the REGIA servers and are accessible from any computer
- Easy to use. It is enough to have a computer with Internet connection
- All services are managed through the web browser

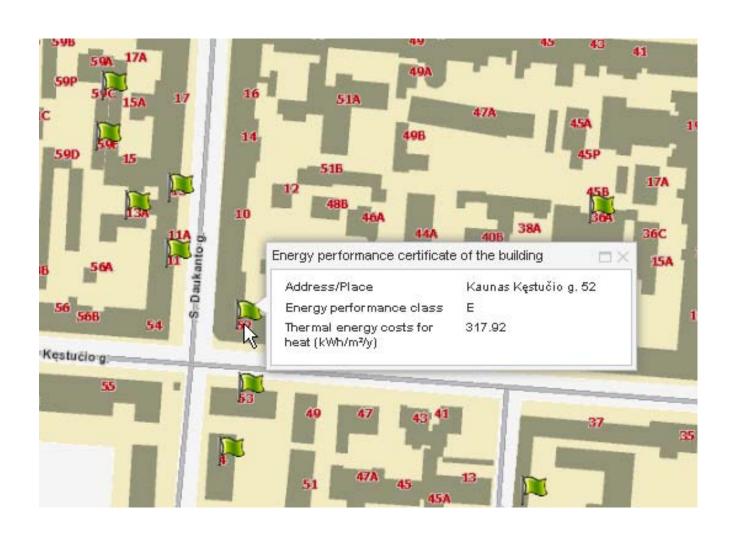
BASIC DATA PLATFORM



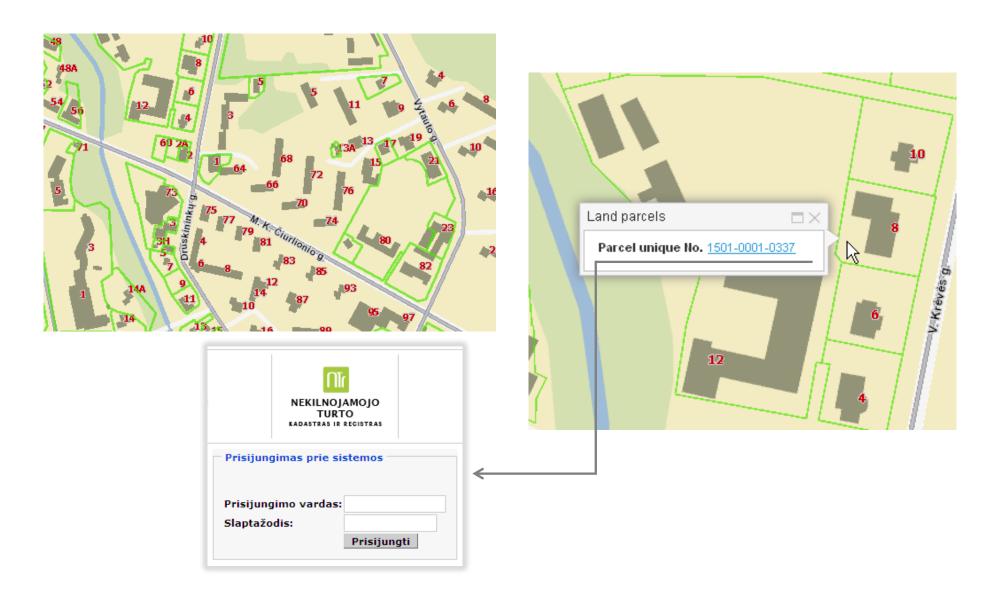
ADDRESSES AND LEGAL ENTITIES



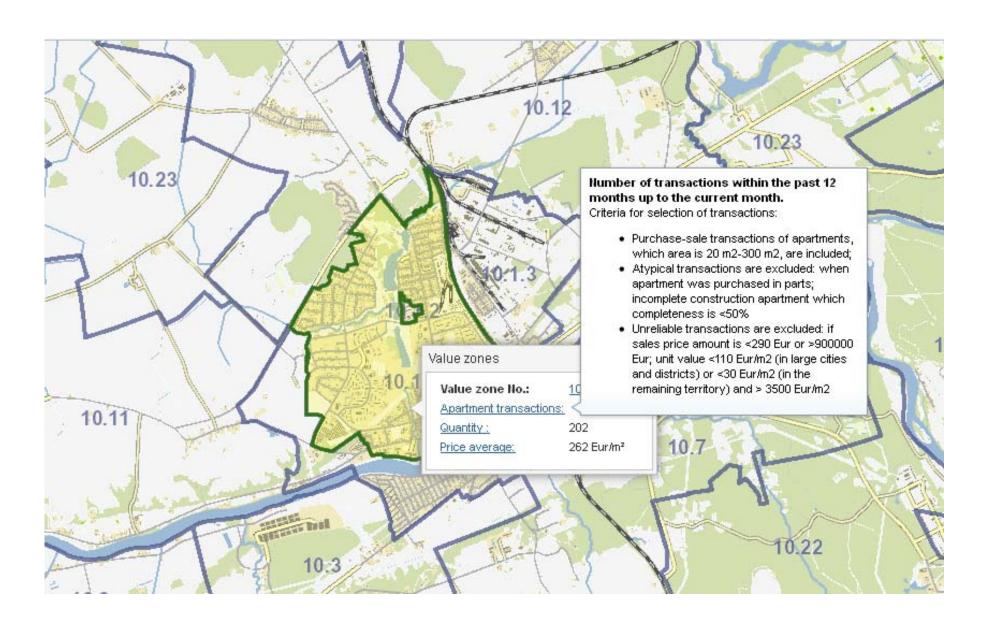
ENERGY PERFORMANCE CERTIFICATES OF BUILDINGS



LAND PARCELS

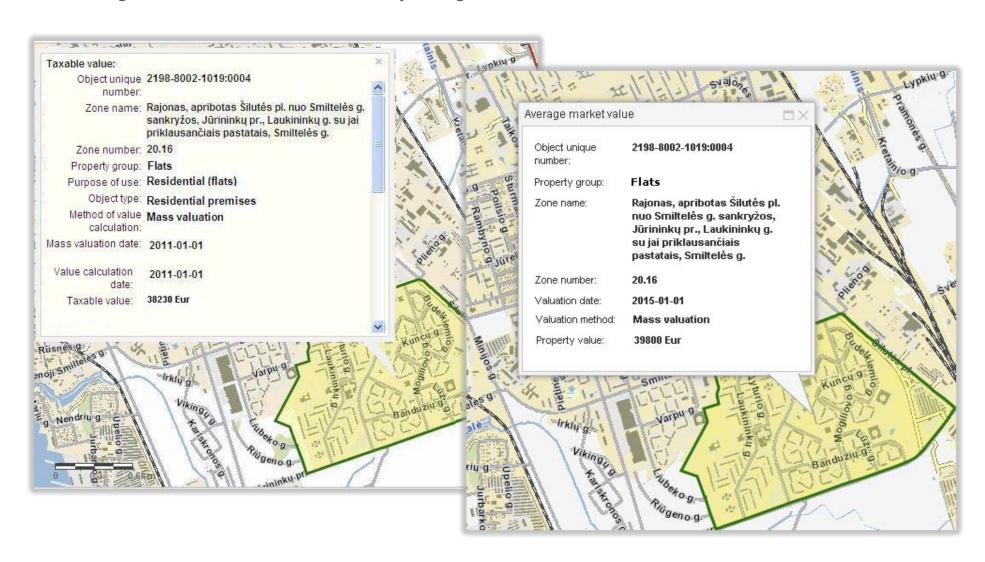


REAL PROPERTY VALUE ZONES



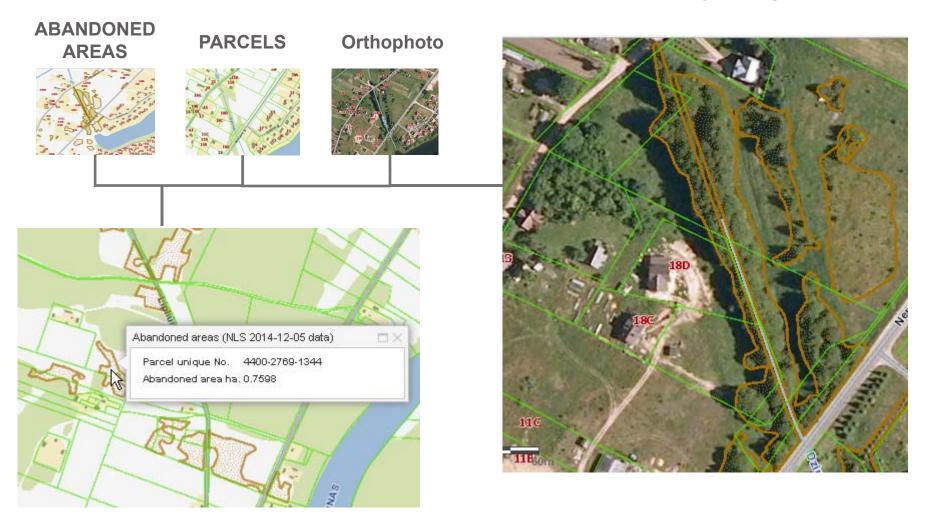
TAXABLE AND AVERAGE MARKET VALUES

Users of the REGIA service knowing the unique number of the property may find taxable and average market values calculated by using mass valuation method



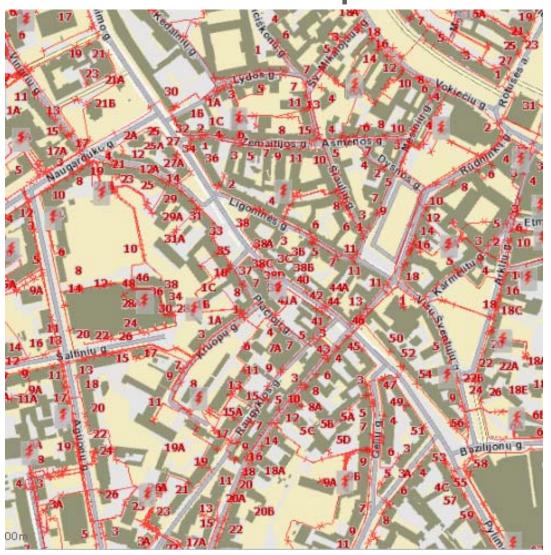
ABANDONED AREAS

Information of the National Land Service at the Ministry of Agriculture



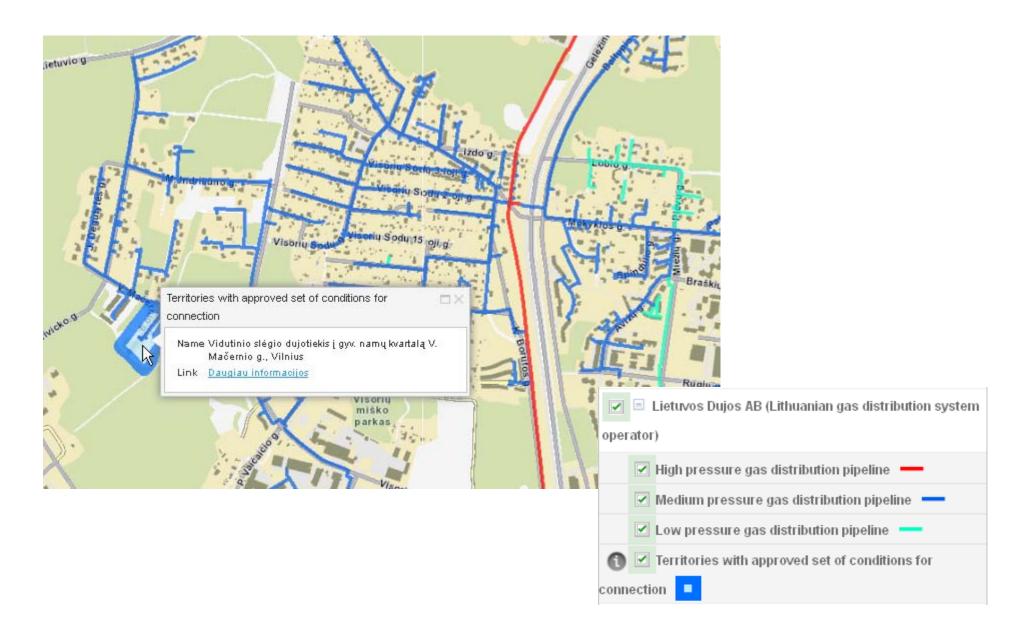
ELECTRICAL ENERGY SUPPLY DATA

Lesto – electrical power distribution network operator





GAS DISTRIBUTION SYSTEM DATA



OTHER INSTITUTION'S DATA



DEPARTMENT OF CULTURAL HERITAGE UNDER THE MINISTRY OF CULTURE



STATE SERVICE FOR PROTECTED AREAS UNDER THE MINISTRY OF ENVIRONMENT



STATE FOREST CADASTRE OF THE REPUBLIC OF LITHUANIA



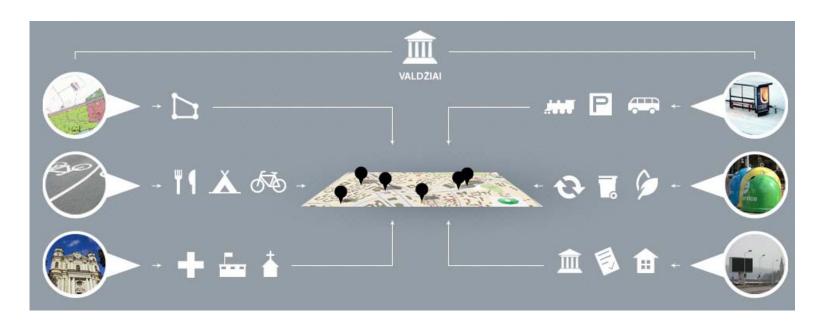
MINISTRY OF EDUCATION AND SCIENCE OF THE REPUBLIC OF LITHUANIA

REGIA SERVICES FOR GOVERNMENT

Given the needs of municipalities, municipal employees can create and publish data and information about the following:

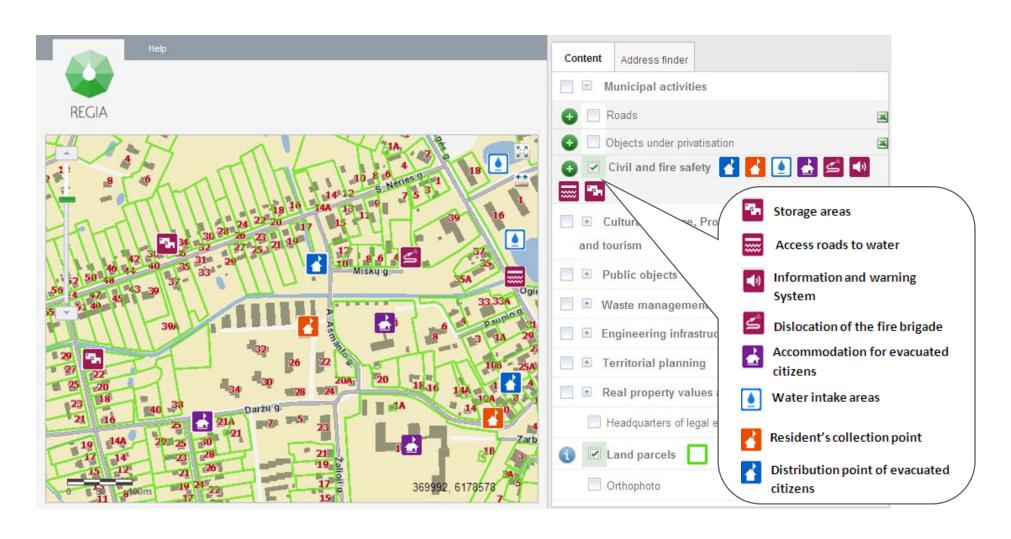
- Territorial planning
- Recreation and tourism
- Public objects

- Engineering infrastructure and communications
- Waste management
- Other important objects

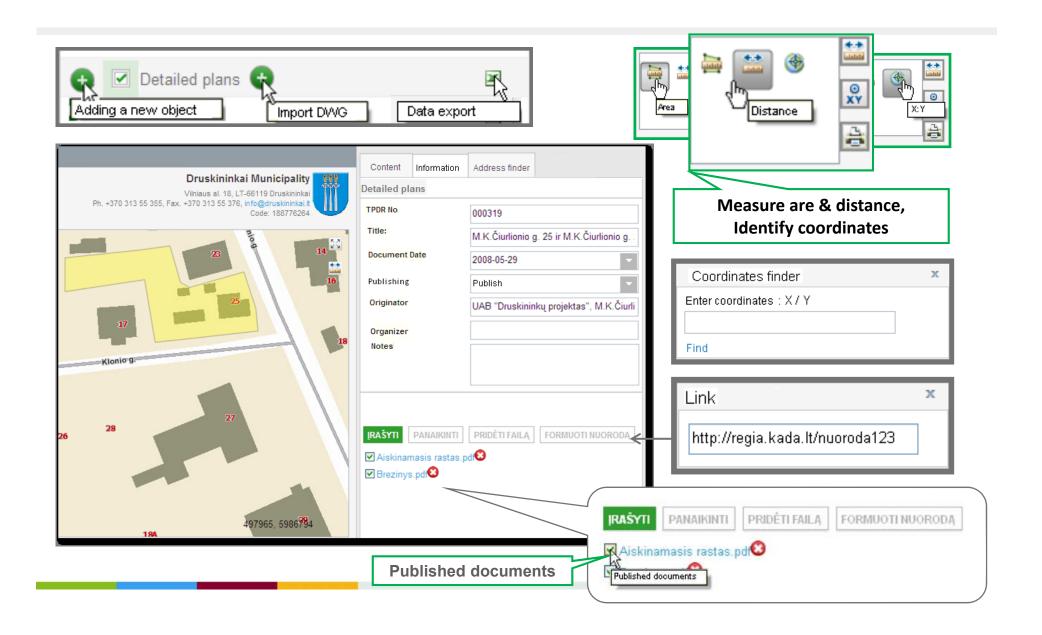


REGIA SERVICE ADMINISTRATOR ENVIRONMENT

Within its managed data layer, the administrator can store and manage own data, information or documents, create and provide services based on geo-referenced data.

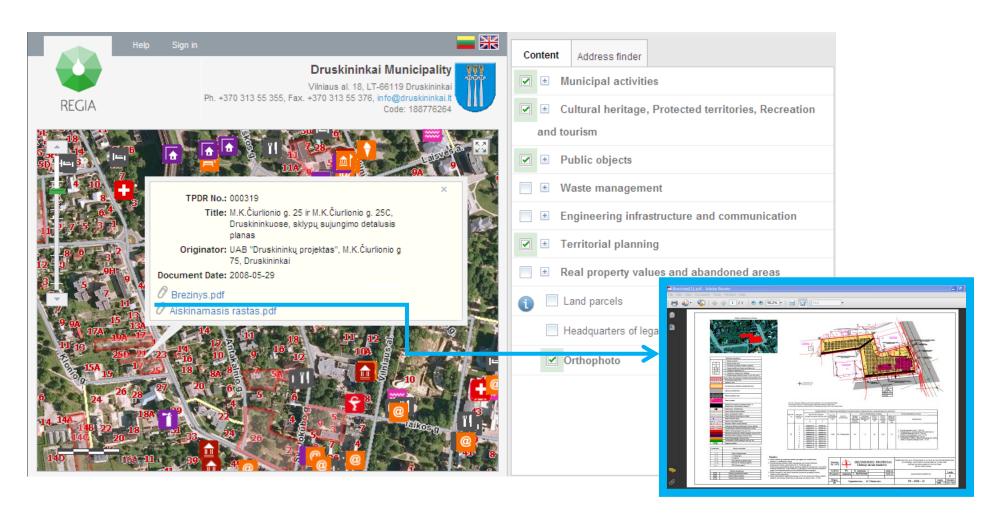


EASY TO USE, USEFUL TOOLS

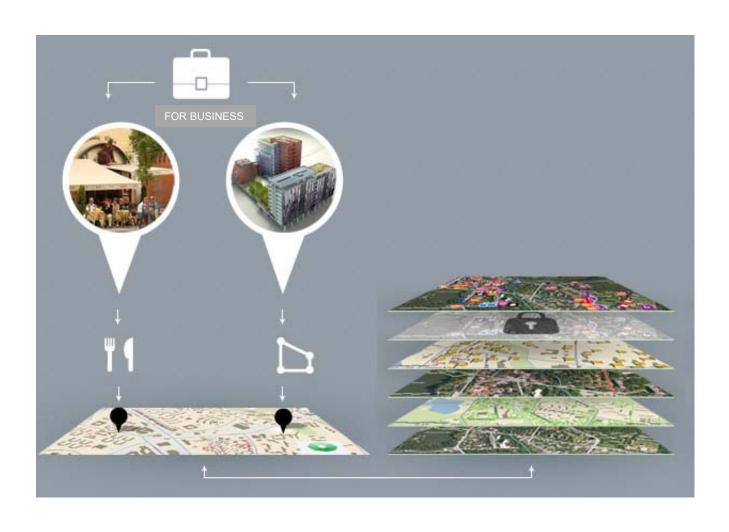


PUBLIC REGIA

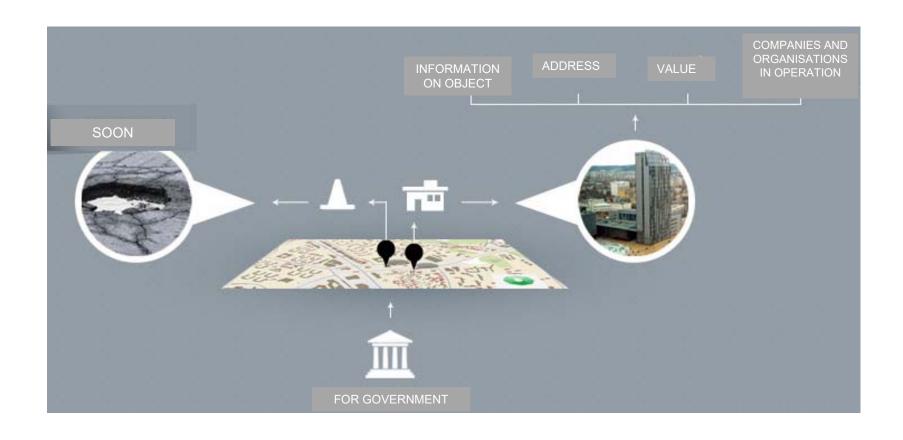
- It is up to the user to decide whether his data layer is publicly visible and who is entitled to use it
- REGIA services in the review mode are publicly accessible



REGIA SERVICE FOR BUSINESS

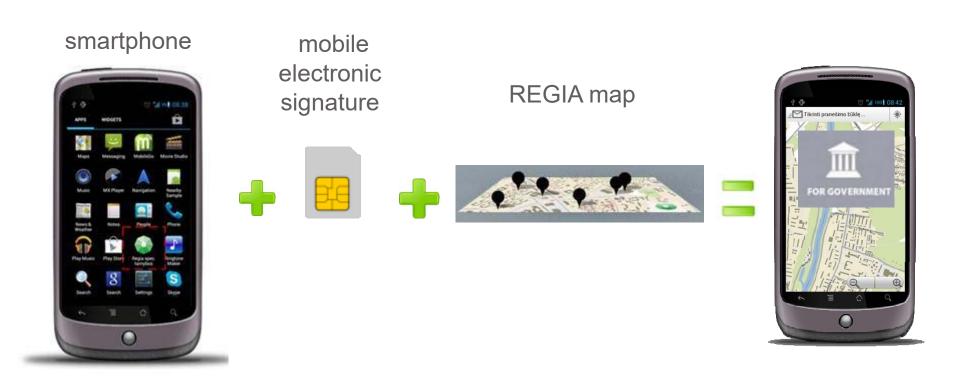


REGIA SERVICE FOR CITIZENS



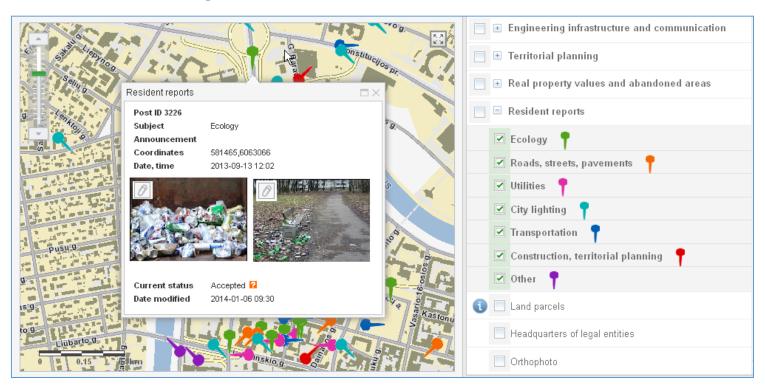
MOBILE MAPPING E-SERVICES

Services are intended to notify of problem



RECEIVING NOTIFICATION IN REGIA ENVIROMENT

- Location is displayed in REGIA map
- Notification contains: data on messenger
 - problem description & photos
 - date, time and place of sending
- Administrating of notifications





Contacts:

Arvydas Bagdonavičius Deputy Director

State Enterprise Centre of Registers +37068720252

Arvydas.Bagdonavicius@registrucentras.lt

arvydasbag@gmail.com

www.registrucentras.lt

www.regia.lt