### Programa Mananciais

Upper Tietê water sources urban and environmental sanitation
Urban context and Municipality of São Paulo actions and works
1994-2018

Prefeitura do Municipio de São Paulo Secretaria Municipal de Habitação June, 2018

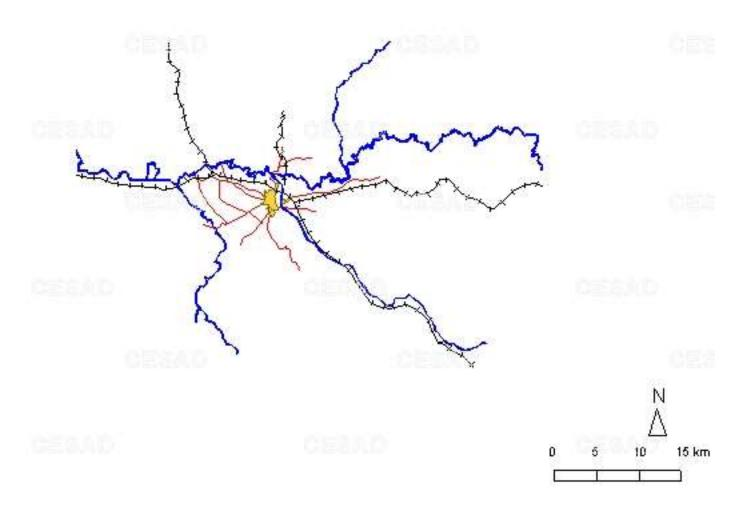
# São Paulo metropolitan area growth and urban sprawl

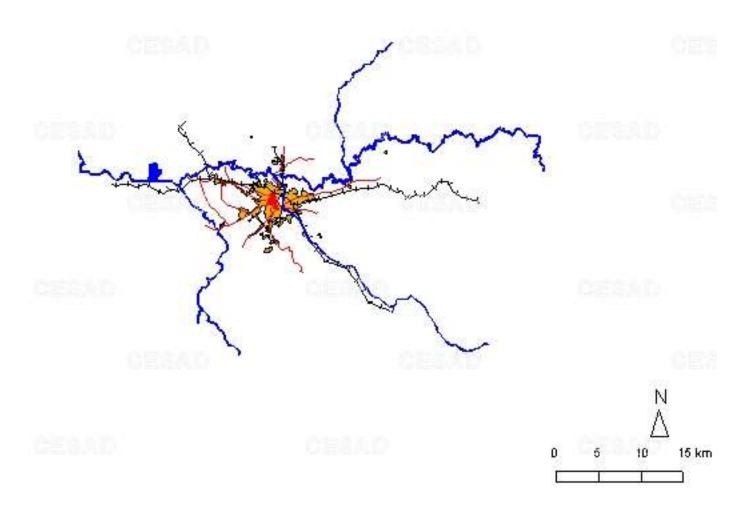


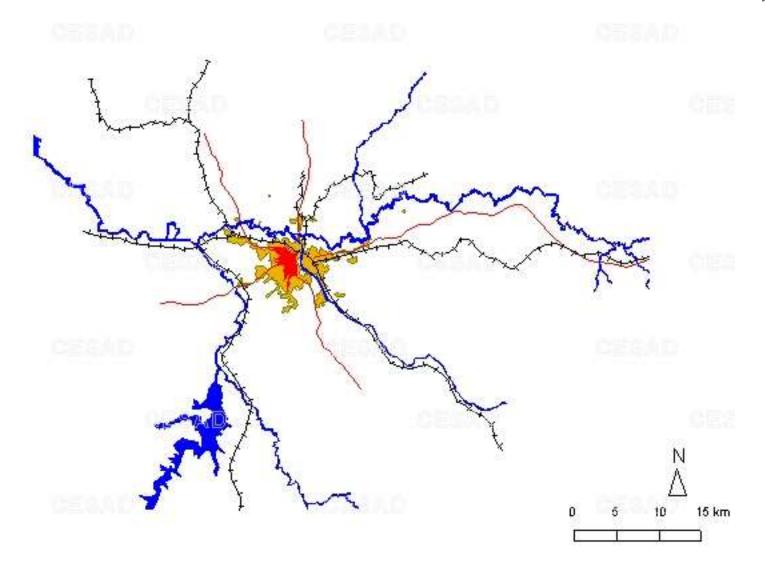
### São Paulo Metropolitan Area facts:

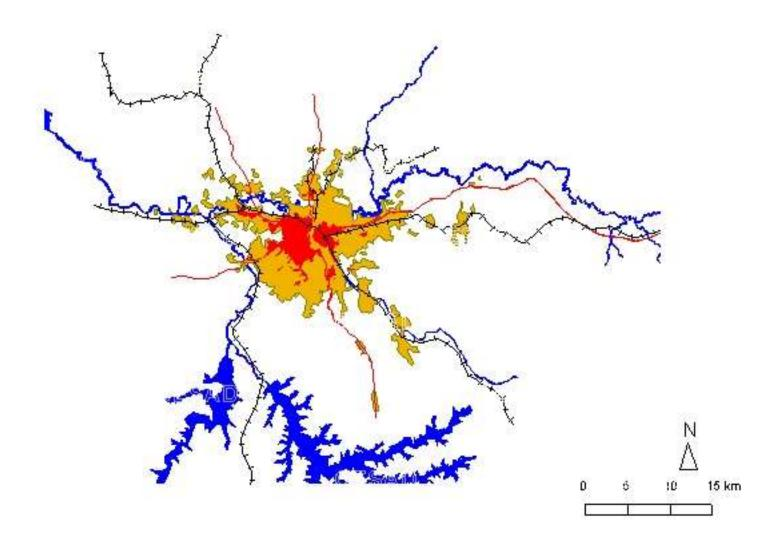
- 21.4 million inhabitants (2017) – 10% of Brazilian population;
- 39 municipalities;
- R\$ 1.1trillion GDP =
   ca. US\$ 350 billion
   (2015) 18% of
   Brazil's GDP and 54%
   of São Paulo State
   GDP.

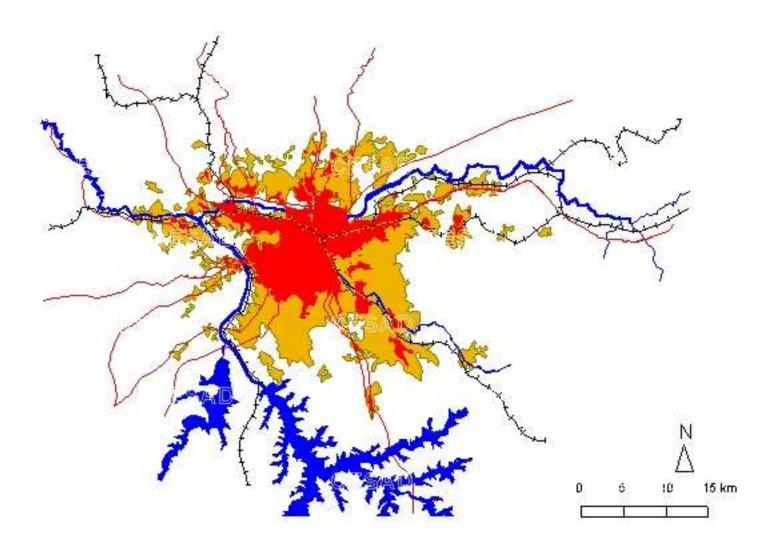
Source: NASA - Geocover - 2000

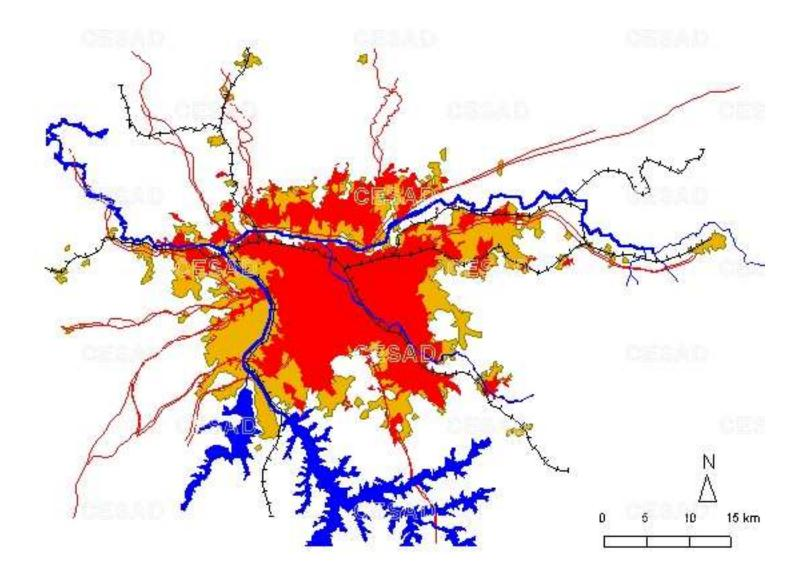


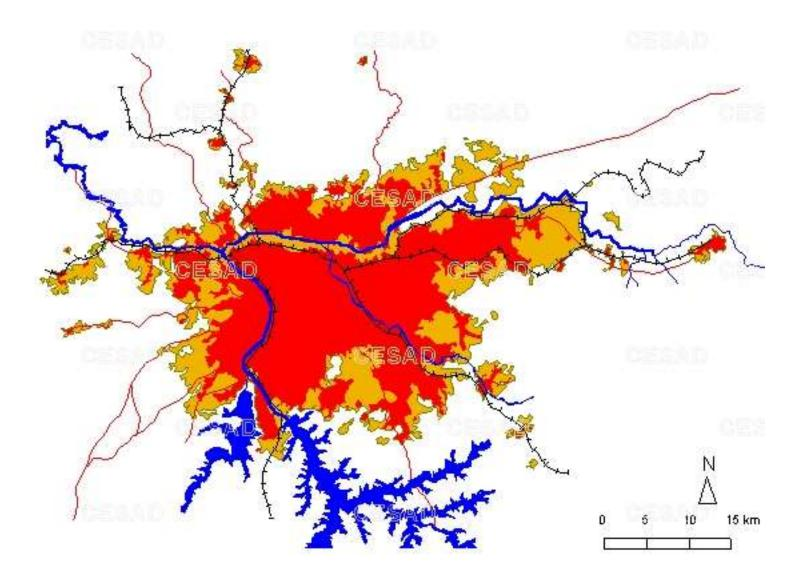


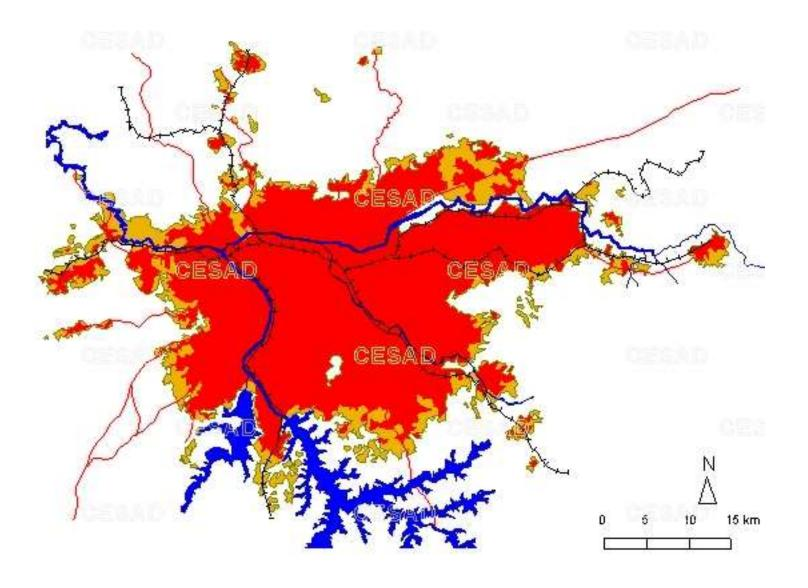


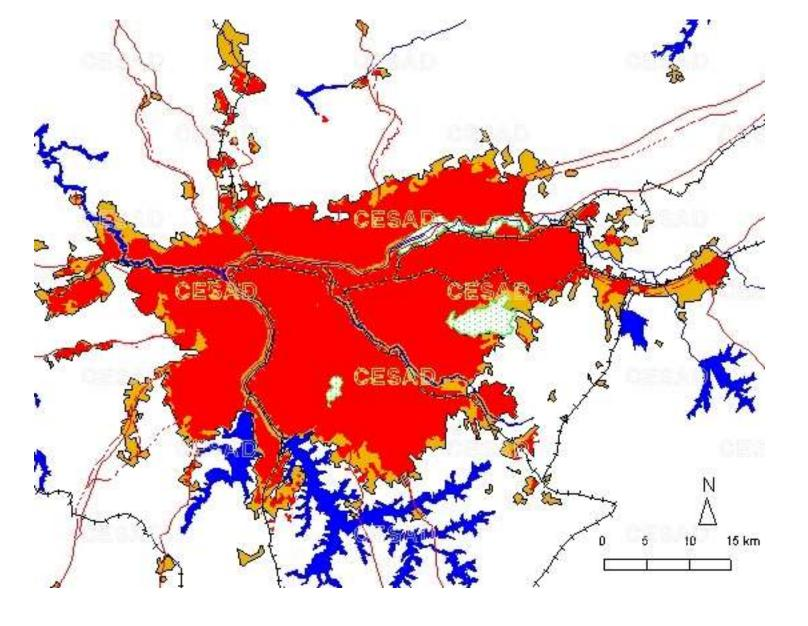


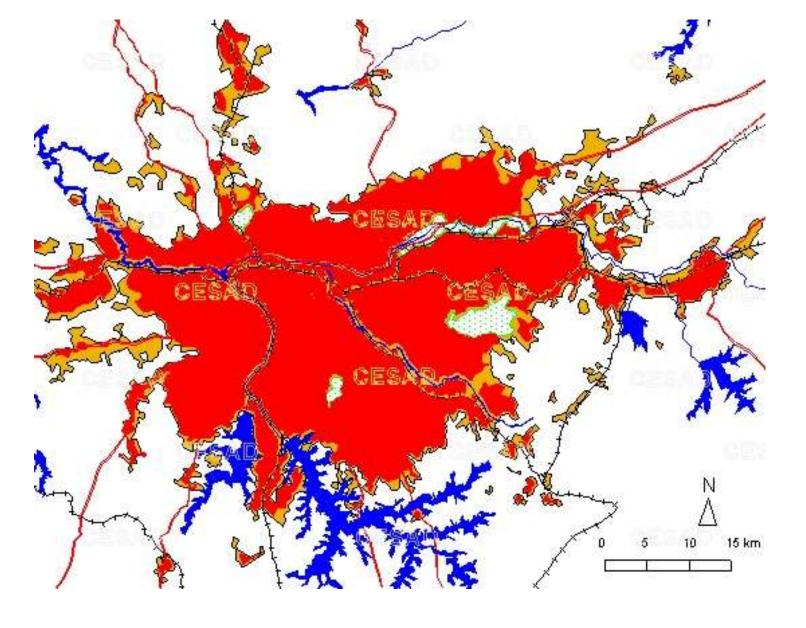




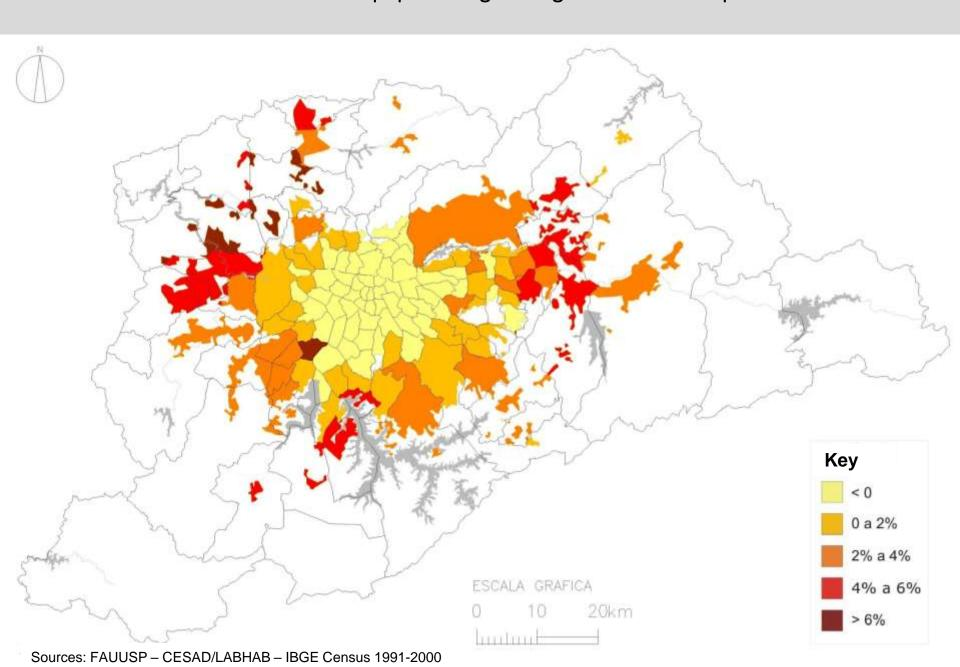




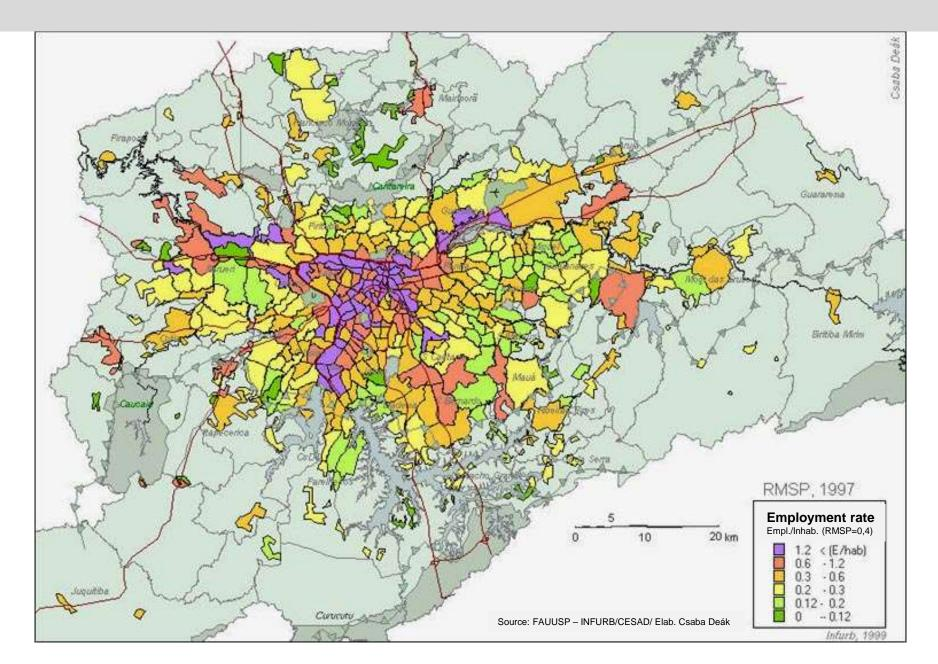




São Paulo metropolitan area Annual population growth geometrical rates per district – 1991-2000

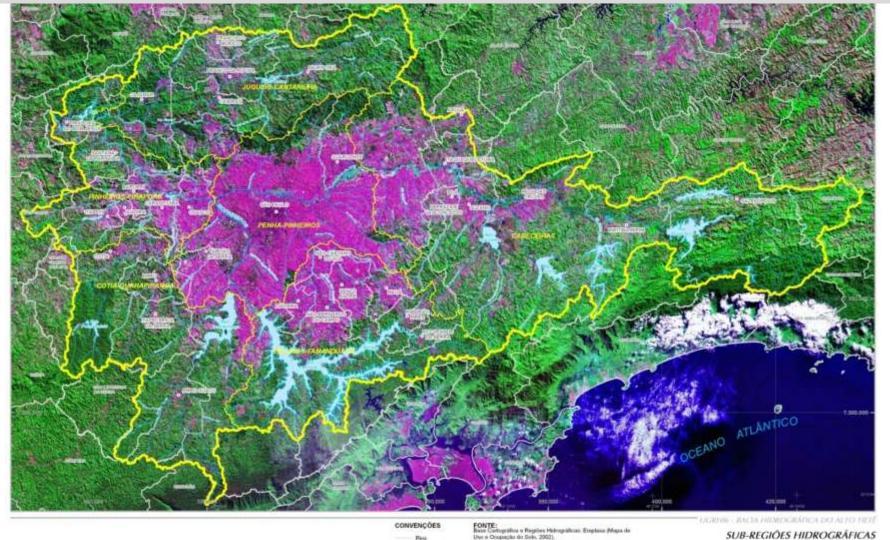


# São Paulo metropolitan area **Employment space distribution– 1997**



# São Paulo metropolitan area urban sprawl and environment

### São Paulo metropolitan area Urban sprawl and environment **Urban area vs. Upper Tietê river basin**



FONTE:

Floss

Composit Signa

Signa

Signa

Signa

Composit Signa

Composit Signa

Composit Signa

Signa

Signa

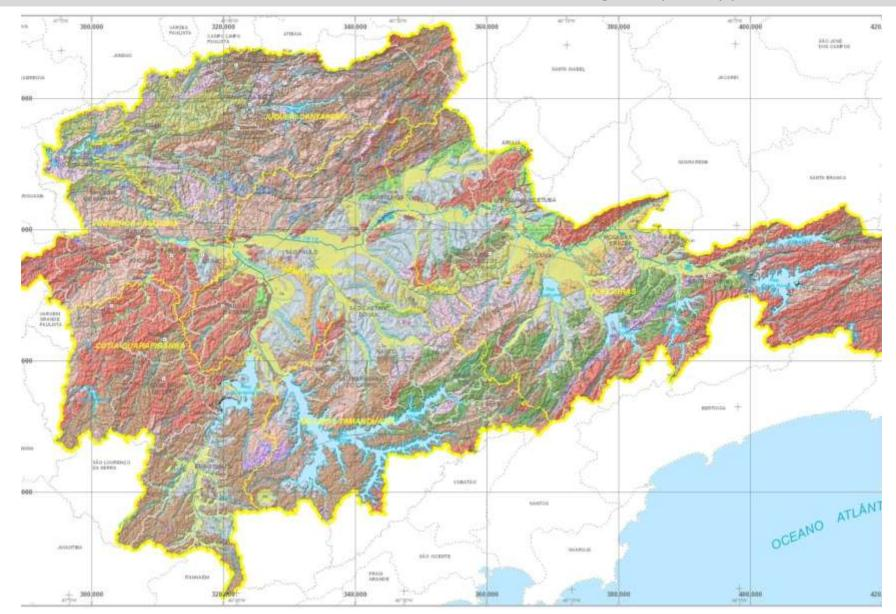
Signa

Composit Signa

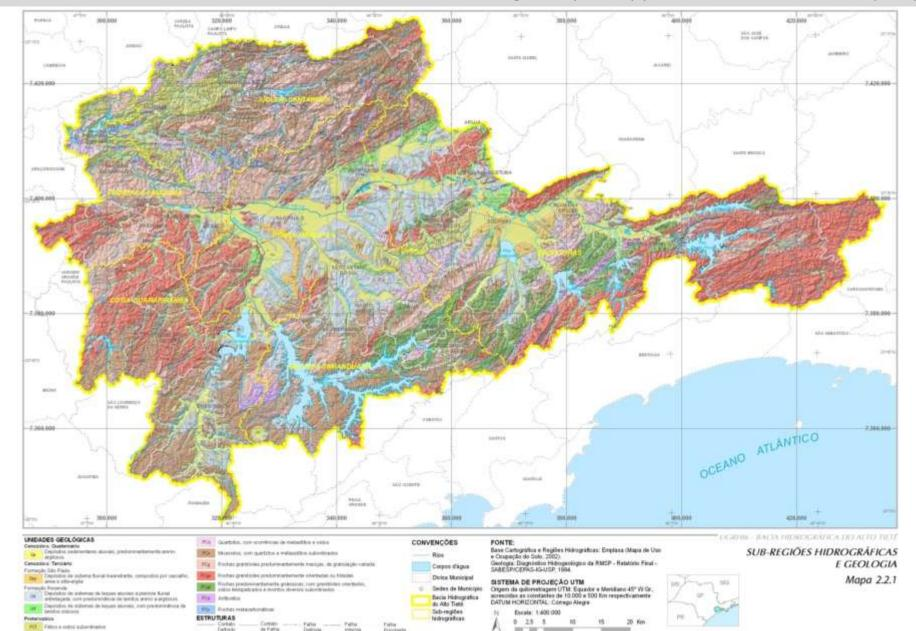
Sig

Mapa 2.1.1

### São Paulo metropolitan area Urban sprawl and environment **Geologic map of Upper Tietê river basin**



#### São Paulo metropolitan area Urban sprawl and environment Geologic map of Upper Tietê river basin (map key)



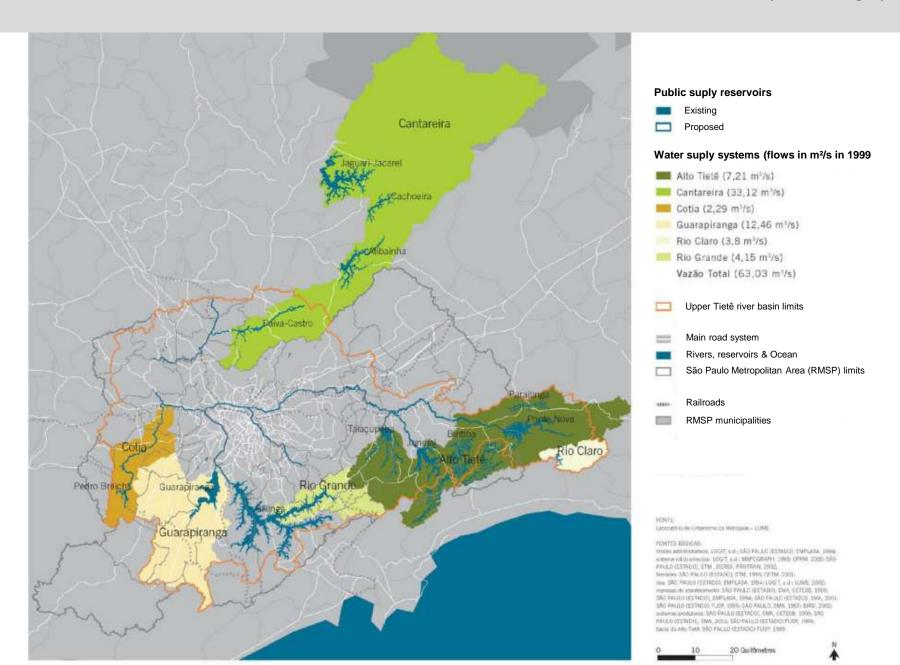




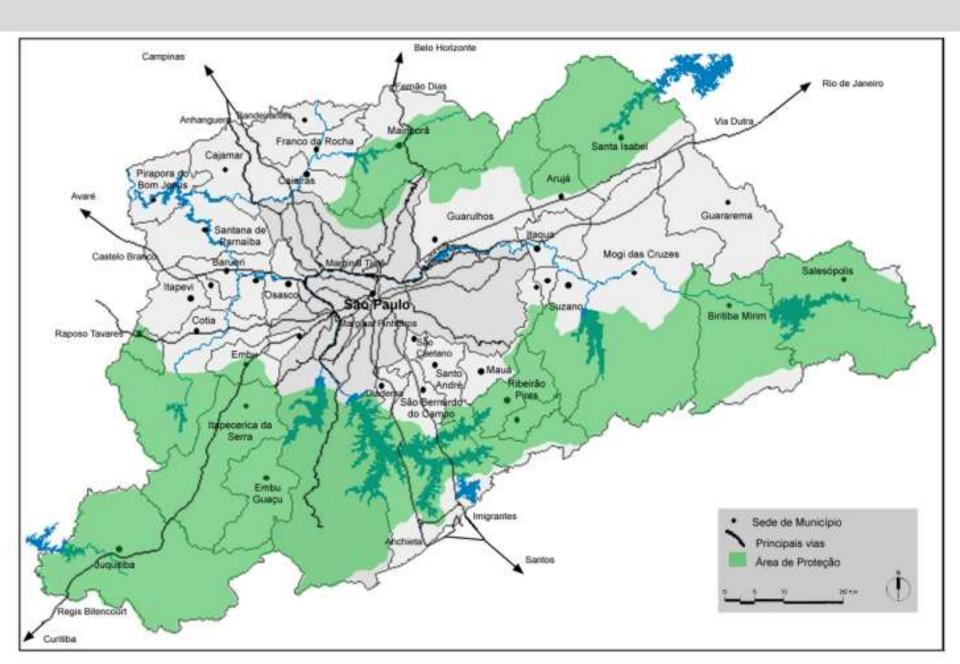


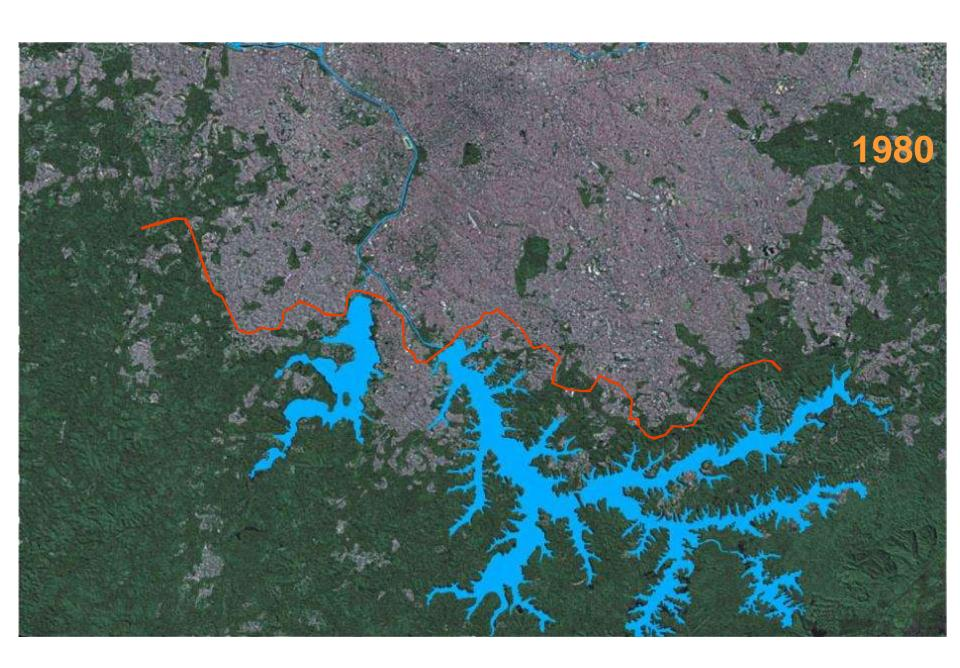


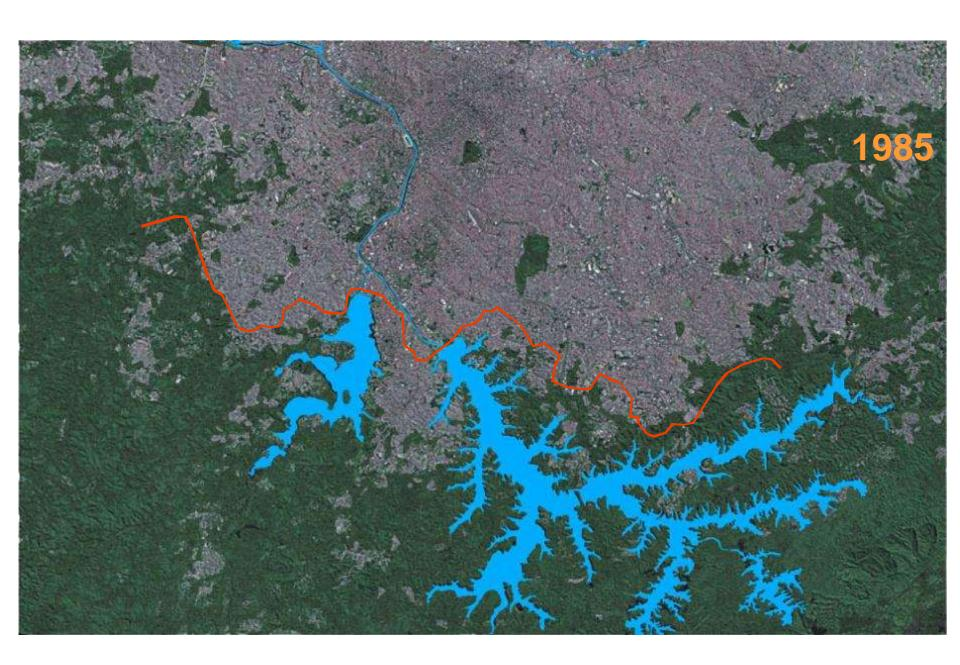
## São Paulo metropolitan area Water sources and water producing systems

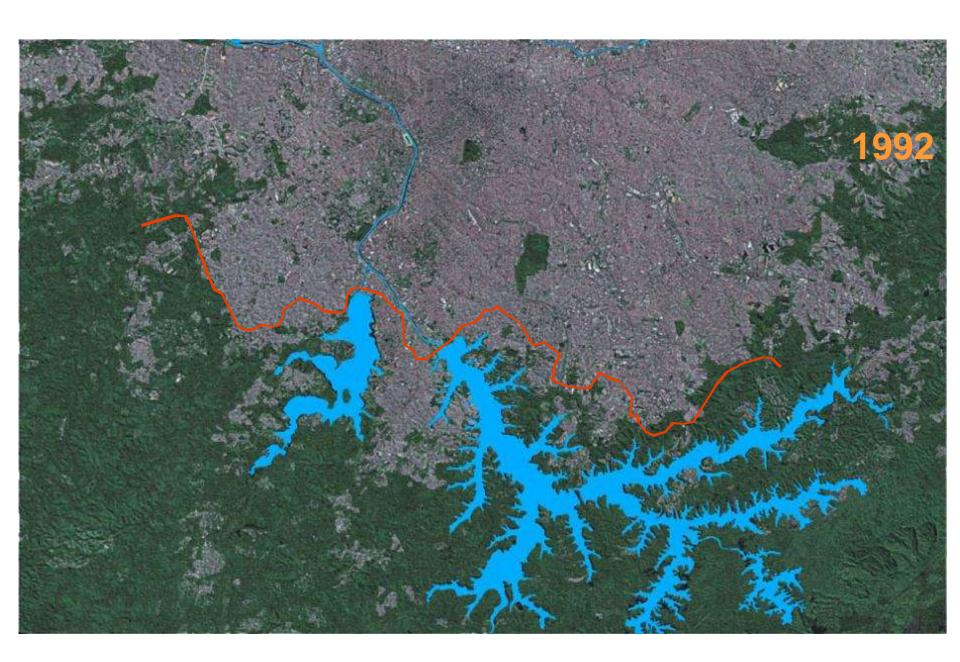


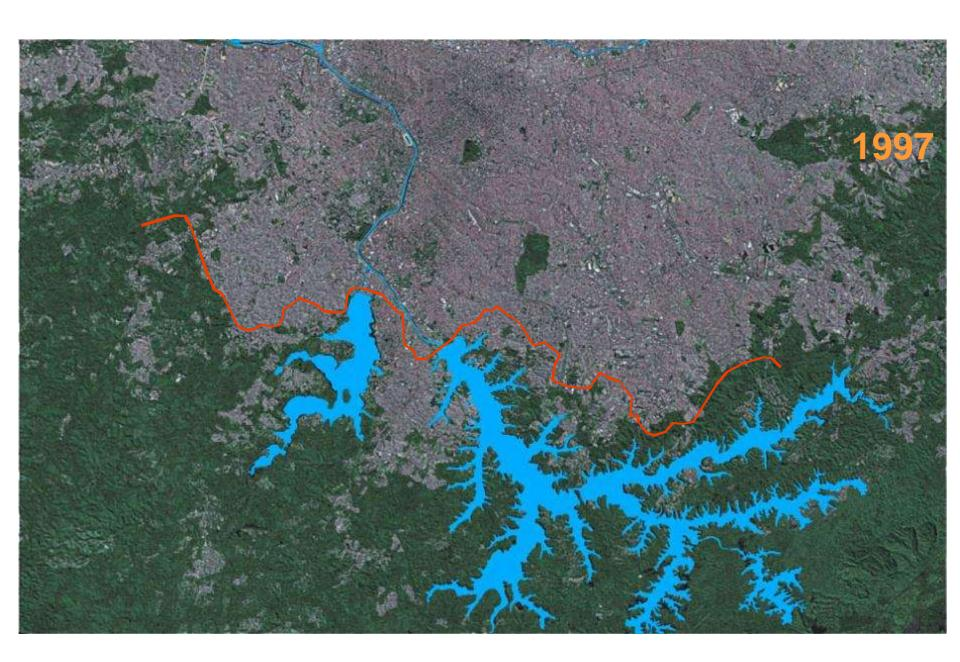
# São Paulo metropolitan area Water sources protection regulation

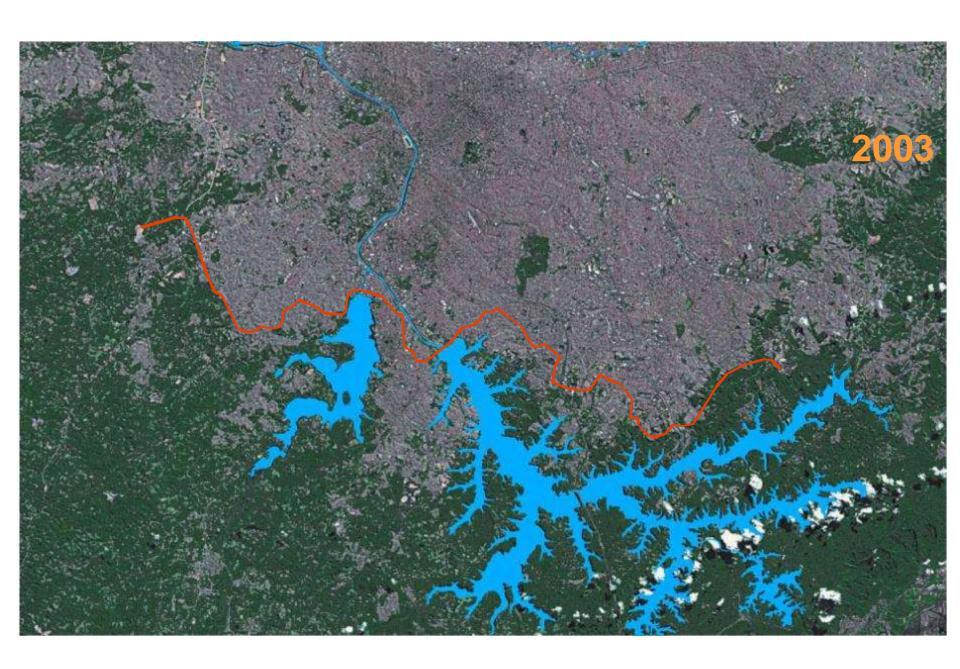














Chácara Santa Maria – Land uses 1994



Chácara Santa Maria – Land uses 2000

### Programa Mananciais Municipality of São Paulo actions and works

### Program's record

PROGRAMA MANANCIAIS	PHASE 1	PHASE 2	PHASE 3
Time period	1994 - 2007	2008 - 2012	2013 - ongoing
Water basins	Guarapiranga Reservoir	Guarapiranga and Billings reservoirs	Guarapiranga and Billings reservoirs
Beneficiary families	24.146	75.071	48.624
Number of upgraded settlements	140	83	63
Completed housing units	1.571 <sup>1</sup>	1.795 2	0
Ongoing housing units works	0	3.860 3	0
Investment (Brazilian currency )	R\$ 214 million	R\$ 1,2 billion	R\$ 2,8 billion
Date	agosto/1995	abril/2008	outubro/2012
Investment (USD )	US\$\$ 225,3 million	US\$ 571,4 million	US\$ 1,38 billion

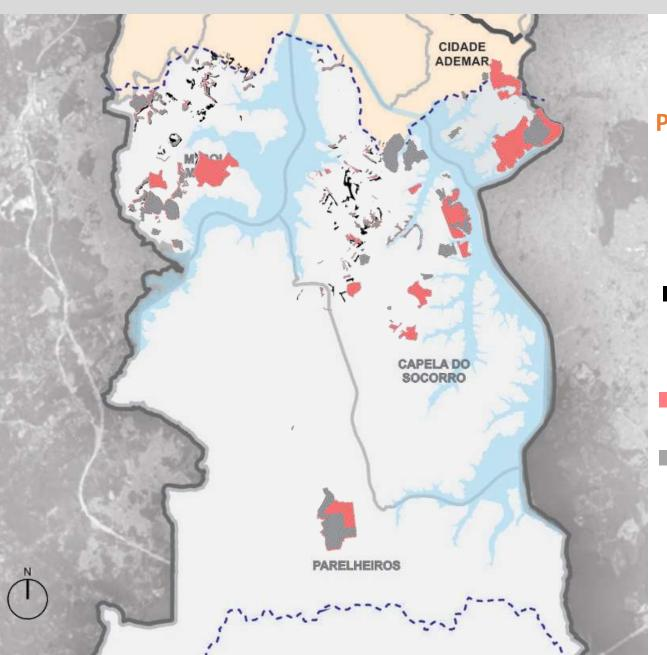
#### Notes:

<sup>&</sup>lt;sup>1</sup> Celso dos Santos housing estate (160 housing units); Pascoal Melantonio housing estate (102 h.u.); IV Centenário housing estate (266 h.u.) and others inside upbraded settlements;

<sup>&</sup>lt;sup>2</sup> Mata Virgem (407 h.u.); Pq. Novo Santo Amaro V (200 h.u.); e América do Sul (1.188 h.u.) estates;

<sup>&</sup>lt;sup>3</sup> Espanha estate (3.860 u.h.).

#### Upper Tietê water sources urban and environmental sanitation PROGRAMA MANANCIAIS



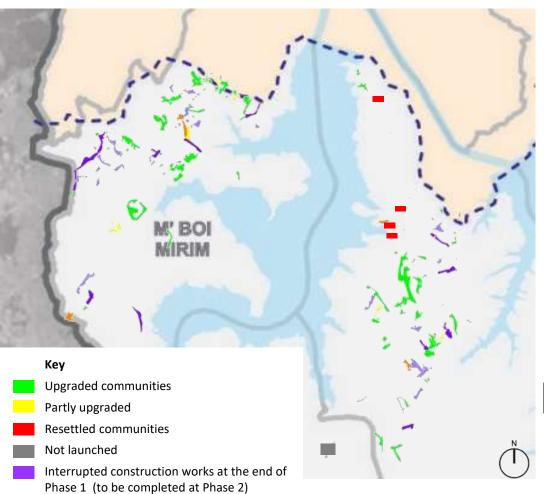
#### **PROGRAMA MANANCIAIS**

#### Key

- Phase 1 1994-2007 (BIRD funded, a.k.a. Guarapiranga basin environmental sanitation program)
- Phase 2 2008-2012
  (Federal and São Paulo State funded)
- Phase 3 2013-ongoing (Currently only São Paulo City funded)

Phase 1 areas postponed to Phase 2

### PROGRAMA MANANCIAIS - Phase 1 - "Guarapiranga Program" - 1994-2007



Not launched construction works (to begin at

Partly upgraded (to be completed at Phase 2)

Phase 2)

FASE 1 - Overview	Nº OF AREAS	Nº OF FAMILIES
Upgraded communities	74	12.504
Resettled communities	4	162
Partly upgraded	8	1.172
Not launched	2	178
Interrupted works at the end of Phase 1 (to be completed at Phase 2)	13	4.090
Not launched works (to begin at Phase 2)	30	4.586
Partly upgraded (to be completed at Phase 2)	9	1.454
TOTAL	140	24.146
TOTAL	140	24.146

52

10.130

Upper Tietê water sources urban and environmental sanitation PROGRAMA MANANCIAIS – Phase 1 – Programa Guarapiranga



### Upper Tietê water sources urban and environmental sanitation PROGRAMA MANANCIAIS – Phase 1 – Programa Guarapiranga

Parque Novo Santo Amaro VII

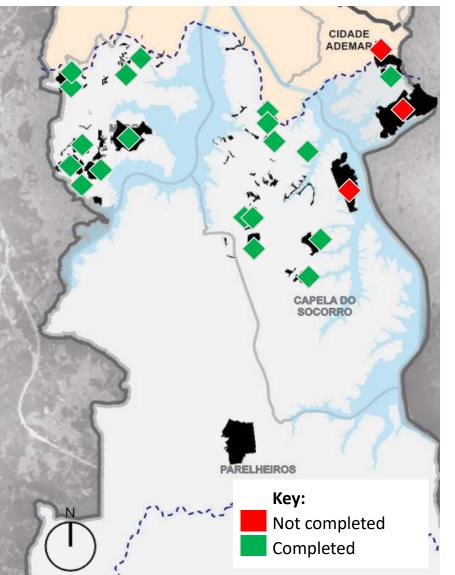


Before works



After works

### PROGRAMA MANANCIAIS – Phase 2 / PAC 1



	Nº	Settlement	Beneficiary families
	19	CIDADE JÚLIA	5459
	20	NOVA PANTANAL	1725
3S	21	JD ELD / MATA VIRGEM	8389
BILLINGS	22	CANTINHO DO CÉU	10644
=	23	JD. TOCA	450
뭂	24	CHÁCARA DO CONDE II	642
_	25	JD. NOVO MARILDA	2646
	26	JD. NORONHA	2900
	TOTA	L BILLINGS	34.561

	Nº	Settlement	Beneficiary families
	1	VINTE	594
	2	DEZENOVE	636
	3	VILA RUBI	476
_	4	JD. ICARAÍ II E III	482
GUARAPIRANGA	5	JD. ICARAÍ I	241
Ž	6	JD. HERCULANO	177
Ϋ́	7	ALTO DA RIVIERA B	195
Е	8	PQ. N STO A V / LUZ S	389
≴	9	PQ. N S A VII	255
ΑF	10	JARARAÚ II	129
$\supset$	11	CIDADE IPAVA / VILA JACI	6228
0	12	BOULEVARD DA PAZ	3282
	13	PQ. DAS CEREJEIRAS	728
	14	JD. CAP /SANTA BÁRBARA	477
	15	ANGELO TARSINI	326
	16	CAVALO BRANCO	1000
	17	CARDEAL ROSSI	100
	18	ARIZONA	2400
	TOTA	L GUARAPIRANGA	24.753

(\*) **PAC 1** = first stage of Federal "Growth acceleration program"

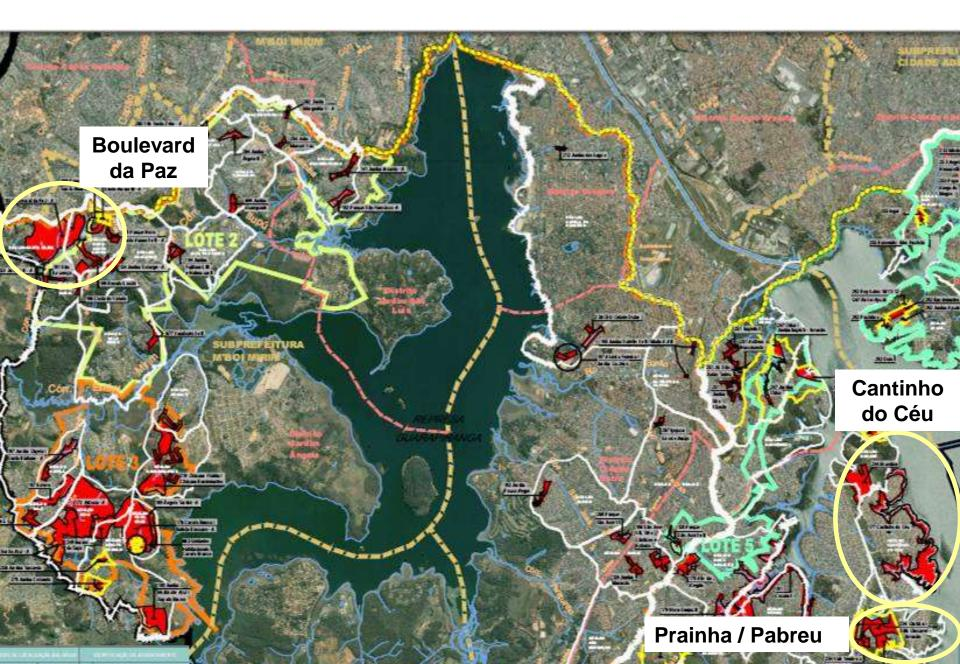
## Upper Tietê water sources urban and environmental sanitation **PROGRAMA MANANCIAIS**

### PROGRAMA MANANCIAIS – Phase 2 / PAC 1

	GUARAPIRANGA			BILLINGS			TOTAL							
PHASE 2 - OVERVIEW	PA	C 1	Not	: PAC	PA	C 1	Not	PAC	P.A	\C 1	Not	PAC	то	TAL
	nº of areas	nº of fam.												
Ongoing	0	0	0	0	3	24.512	0	0	3	24.512	0	0	3	24.512
Upgraded	11	10.306	10	2.695	3	1.499	0	0	14	11.805	10	2.695	24	14.500
Partly upgraded	1	195	0	0	3	7.271	2	2.898	4	7.466	2	2.898	6	10.364
Nor launched	0	0	13	2.005	0	0	0	0	0	0	13	2.005	13	2.005
Not launched works (to begin at Phase 3)	0	0	19	6.515	0	0	0	0	0	0	19	6.515	19	6.515
Partly upgraded (to be completed at Phase 3)	6	7.614	8	1.256	0	0	4	8.712	6	7.614	12	9.968	18	17.582
TOTAL	18	18.115	50	12.471	9	33.282	6	11.610	27	51.397	56	24.081	83	75.478

Phase 2 areas postponed to Phase 3	37	24.097	
------------------------------------	----	--------	--

### Phase 2 cases - location





### Limits



# Urban upgrade Pabreu / Prainha works

Sewage system
Drainage system
Street paving
Sewage pumping station

Contractor: Planova – Finished july/2015.





## PABREU/PRAINHA Sewage punping station





### PABREU/PRAINHA - Rua Santa Paula

Before After





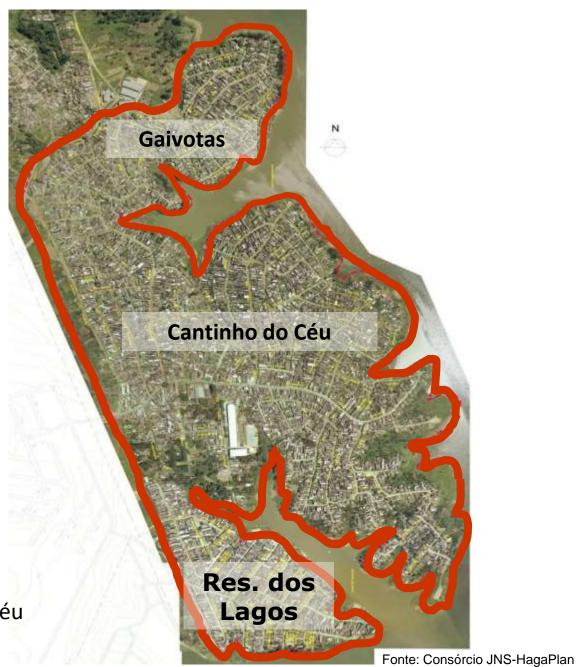


### Cantinho do Céu – Land uses 1954



Fonte: GEOSP

### Cantinho do Céu – limits and work sectors




Complexo Cantinho do Céu



## Basic conception general figures

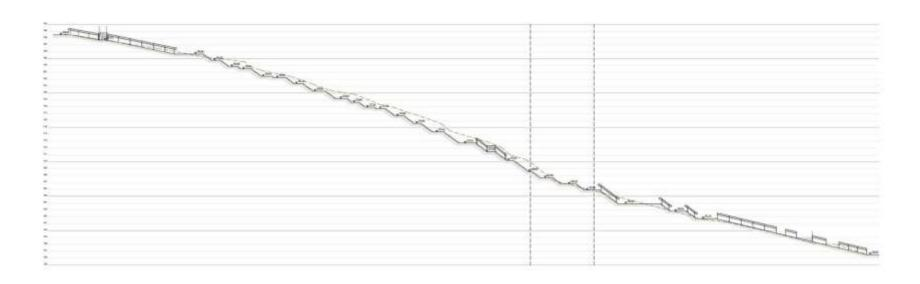
Area	1.543.761,00	m²
Families	10.841	
Resettlement	2.483	
Paving	115.130,00	m²
Drainage system	5.330,00	m
Water supply system	3.253,00	m
Sewage system	2.901,00	m
<b>Geotechnical consolidation</b>	1.780,00	m²
Pedestrian streets and stairs	278,00	m²



## Urban Upgrade pedestrian stairs


### Urban upgrade - pedestrian stairs



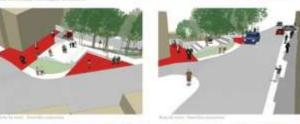


### Urban upgrade - amenities













### Detailed design Park





### Urban works







### Finished works - Park

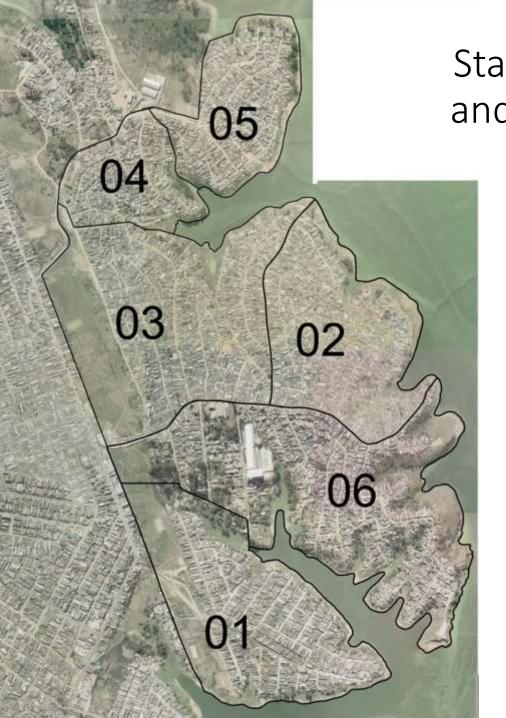






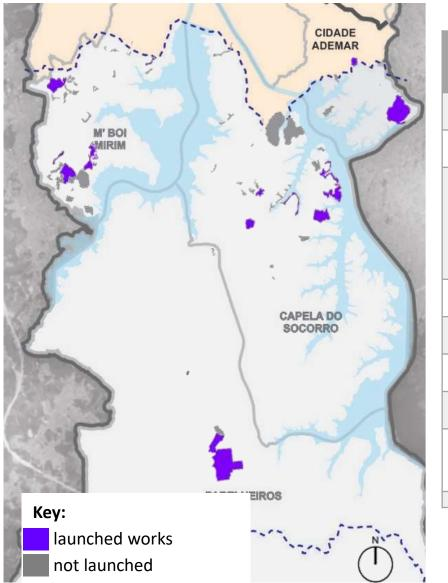






Stages for detailed design and construction works in Phase 3

### **PROGRAMA MANANCIAIS – Phase 3**



Package	Nº of areas per Package ("Lote")	Settlements with ongoing works	Beneficiary families	Built housing units	Resettled families
1	1	Boulevard da Paz	3.872	2.713	1.159
2	17	Jardim Arnaldo - A	2.394	2.282	112
		Jardim Capela / Santa Bárbara – A	2.052	1.790	262
3	13	Arizona - A	3.050	1.793	1.257
		Jardim Tancredo	496	463	33
4	13	Alto da Alegria	2.593	1.950	643
5	8	Jardim Eldorado / Mata Virgem - Setor 1	5.174	4.651	523
6	4	Cocaia I	5.433	4.245	1.188
7	04	Cantinho do Céu - Etapa 2 - Trecho1	7.202	6.277	925
8	06	UNIFAG - Vargem Grande e Novo Silveira/Chácara Boa Esperança	5.746	4.509	1.237
	64		38.012	30.673	7.339

## MANANCIAIS PHASE 3 Ranking criteria

- Risk areas, including those listed at 1998's State Decree ruled
   Water sources environmental recovery emergency plan ("Plano Ermergencial")
- Areas in which court ruling demands environmental and/or risk remediation
- Phase 2 remaining areas

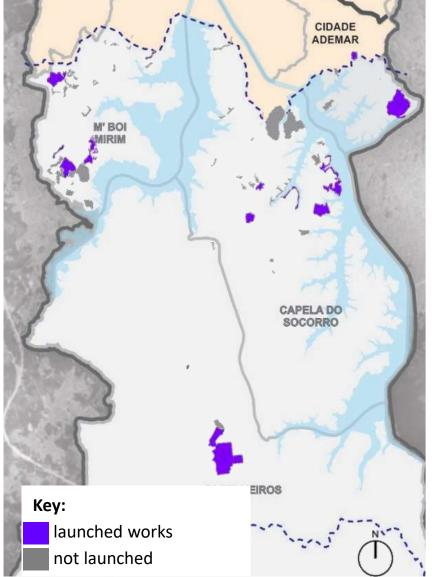
### **TOTAL FIGURES:**

Contracted construction work = 8 packages covering 64 areas

Priority at PAC 2(\*) = 23 areas

(\*) PAC 2 = Federal "Growth Acceleration Program", canceled in 2017

### PROGRAMA MANANCIAIS – Phase 3 / São Paulo City funded



## Launched / ongoing construction works

GUARAPIRANGA

N <sub>0</sub>	Settlement	Beneficiary families
1	BOULEVARD DA PAZ	3282
2	JARDIM ARNALDO - A	656
3	CHÁCARA FLÓRIDA/BAND	1000
4	JD CAPELA/STA BARB - A	477
5	ARIZONA-A	2524
6	JARDIM ROSCHEL	52
7	ALTO DA ALEGRIA	918
T	OTAL GUARAPIRANGA	8.909

**BILLINGS** 

Nº	Settlement	Beneficiary families	
8	JD ELDORADO/MATA VIR	3260	
9	A REMAZ/ MISS V/P G M	653	
10	COCAIA I	1475	
11	CANTINHO DO CÉU	5271	
12	UNIFAG - VARGEM GDE	4097	
	TOTAL BILLINGS	14.756	

## **MANANCIAIS**

ongoing actions and works

## **MANANCIAIS**

Construction works

### PAC MANANCIAIS - PAC 1

**Scope:** Federal government funded precarious settlement upgrade at Billings e Guarapiranga basins, in São Paulo city, regarding "Programa Moradia Digna, Ação de Apoio a Urbanização de Assentamentos Precários" — integrated housing and urban infrastructure works, landhold regularization and social and environmental inclusion actions.

**Beneficiary families: 44.343** 

Works goal: 5.340 housing units and infrastructure upgrade benefiting 44.343 families.

Investimento: R\$ 445.486.455,52 (P0 + BDI)

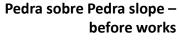
# PAC MANANCIAIS – PAC 1 – Ongoing construction works - BILLINGS CIDADE II II A SETTIENAENT

### **CIDADE JÚLIA SETTLEMENT**

### Scope:


Geotechnical consolidation, water supply, drainage and sewage systems, stream channeling, paving, road system and urban amenities. Housing units for internal resettlement

Contract status	Closed / ended
Beginning/end of works	Aug-08/aug-14
Construction works completion	Part
beneficiary families	5,499
By urban upgrade	4,689
Resettled	770
New housing units	5
Housing financial aid	193
Financial compensation / others	572
Destination for families in housing financial aid	"Espanha" housing estate
Existing court decision	yes
To be continued at Phase 3	Yes – included in Area 253









Pedra sobre Pedra slope after works

### PAC MANANCIAIS - PAC 1 - Ongoing construction works - BILLINGS

### CANTINHO DO CÉU/GAIVOTAS SETTLEMENT

### Scope:

Geotechnical consolidation, water supply, drainage and sewage systems, stream channeling, paving, road system and urban amenities. Housing units for internal resettlement

Housing units for internal resettlement					
Contract status	Closed / ended				
Beginning/end of works	Aug-08/aug-14				
Construction works completion	Part				
beneficiary families	Not available				
By urban upgrade					
Resettled					
New housing units					
Housing financial aid					
Financial compensation / others					
Destination for families in housing financial aid	"Espanha" housing estate				
Existing court decision	yes				
To be continued at Phase 3	Yes				



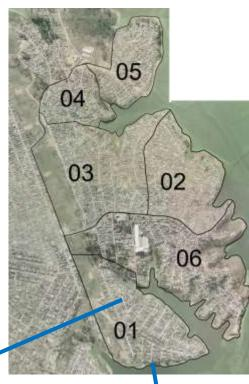
Rua Gaivota do Lago (Aug/08)



Rua Gaivota do Lago (Jun/09)



Pq Linear Park – Stage 1-Parte 5 (Nov/10)





Linear Park – Stage 1-Part 5 (Jun/11)

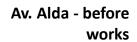
# PAC MANANCIAIS – PAC 1 – Ongoing construction works - BILLINGS JD ELDORADO / MATA VIDOERA GETTE

### JD ELDORADO / MATA VIRGEM SETTLEMENT

### Scope:

Geotechnical consolidation, water supply, drainage and sewage systems, stream channeling, paving, road system and urban amenities. Housing units for internal resettlement

Contract status	Closed / ended
Beginning/end of works	Jun-08/Nov-12
Construction works completion	Part
beneficiary families	8,389
By urban upgrade	7,306
Resettled	1,083
New housing units	179
Housing financial aid	464
Financial compensation / others	372
Destination for families in housing financial aid	"Espanha" housing estate
Existing court decision	yes
To be continued at Phase 3	yes









Av. Alda - after works

### PAC MANANCIAIS - PAC 1 - closed works - BILLINGS

### **CHÁCARA DO CONDE II Housing Estate**

### Scope:

Geotechnical consolidation, stream channeling, paving, road system and urban amenities. Housing units (Housing complex) not concluded / excluded from the scope.

Contract status	Closed / ended
Beginning/end of works	Jun-08/Nov-12
Construction works completion	Part
beneficiary families	642
By urban upgrade	618
Resettled	24
New housing units	0
Housing financial aid	21
Financial compensation / others	3
Destination for families in housing financial aid	"America do Sul" housing estate
Existing court decision	no
To be continued at Phase 3	no

Linear Park – Reimberg Cocaia – before works









### PAC MANANCIAIS - PAC 1 - closed works - GUARAPIRANGA

### JARDIM CAPELA / SANTA BÁRBARA SETTLEMENT

### Scope:

Geotechnical consolidation, water supply, drainage and sewage systems, stream channeling, paving, road system and urban amenities.

Contract status	Closed / ended
Beginning/end of works	Set-08/set-17
Construction works completion	Part
beneficiary families	477
By urban upgrade	477
Resettled	0
New housing units	0
Housing financial aid	0
Financial compensation / others	0
Existing court decision	no
To be continued at Phase 3	yes

Rua Sena Silva – before works





Rua Sena Silva – after works

### PAC MANANCIAIS - PAC 1 - Obras Concluídas - GUARAPIRANGA

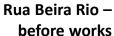
### ARIZONA SETTLEMENT

### Scope:

Geotechnical consolidation, water supply, drainage and sewage systems, stream channeling, paving, road system and urban amenities.

Contract status	Closed / ended
Beginning/end of works	Jun-08/nov-11
Construction works completion	Part
Beneficiary families	2,400
By urban upgrade	2,137
Resettled	263
New housing units	0
Housing financial aid	257
Financial compensation / others	6
Existing court decision	yes
To be continued at Phase 3	yes







Rua Beira Rio

– after works

São Paulo State owned housing company CDHU agreement (nr. 0095/2011) – Housing units provision at GRAJAÚ C and D and 560 of the 1290 units to be built at CHÁCARA DO CONDE housing estate

**Scope: U**rban upgrade at Jardim Pabreu Prainha settlement (1.055 beneficiary families, already concluded) and 560 housing units construction at Chácara do Conde II estate.

New term: 15/06/2018

**Value:** R\$ 56.348.450,09 (prices from Aug/2010)

**Used:** R\$ 18.717.743,31

(at Jardim Pabreu/Prainha, concluded in 2014)

### **Available:**

R\$ 37.630.706,78 (at 2010 prices)
For housing construction at Chácara do Conde II.

### PMSP financial couterpart required:

R\$ 30,1 million (at 2010 prices)



## Mananciais CDHU agreement

### **HOUSING UNITS PHASE 2 – PAC 1**

CDHU Developments PAC 1						
Basin	Administration region	Federal program	Housing Units	Status		
Out of water sources protected areas	M'BOI MIRIM	PAC 1	650	Out of scope		
Out of water sources protected areas	M'BOI MIRIM	PAC 1	118	ca. 50% of construction works completed		
Out of water sources protected areas	M'BOI MIRIM	PAC 1	60	ca. 40% of construction works completed		
GUARAPIRANGA	M'BOI MIRIM	PAC 1	328	Out of scope		
GUARAPIRANGA	CAPELA DO SOCORRO	PAC 1	517	Out of scope - invade		
BILLINGS	CIDADE ADEMAR	PAC 1	96	ca. 70% of construction works completed		
		TOTAL	1.769			
	Out of water sources protected areas Out of water sources protected areas Out of water sources protected areas GUARAPIRANGA GUARAPIRANGA	Basin  Out of water sources protected areas  GUARAPIRANGA  GUARAPIRANGA  CAPELA DO SOCORRO  BILLINGS  CIDADE ADEMAR	Basin Administration region Federal program  Out of water sources M'BOI MIRIM PAC 1  protected areas Out of water sources M'BOI MIRIM PAC 1  protected areas Out of water sources M'BOI MIRIM PAC 1  protected areas GUARAPIRANGA M'BOI MIRIM PAC 1  GUARAPIRANGA CAPELA DO SOCORRO PAC 1  BILLINGS CIDADE ADEMAR PAC 1	Basin Administration region Federal program Housing Units  Out of water sources protected areas  Out of water sources M'BOI MIRIM PAC 1 118  protected areas  Out of water sources M'BOI MIRIM PAC 1 118  protected areas  Out of water sources M'BOI MIRIM PAC 1 60  protected areas  GUARAPIRANGA M'BOI MIRIM PAC 1 328  GUARAPIRANGA CAPELA DO SOCORRO PAC 1 517  BILLINGS CIDADE ADEMAR PAC 1 96		

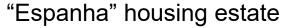
Housing units out of scope 1.495
Remaining housing units 274

### Public – private partnership housing units production



### Location:


- Cidade Ademar administration region
- Distrito Pedreira District
- Balneário São Francisco, Jardim Bandeirante and Jardim Apurá neighborhoods





- 3.860 housing units;
- 193 buildings(Ground floor + 4) / 14 condos;
- 84 comercial plots of land.

### Public – private partnership housing units production



## Mananciais PHASE 3 PMSP CURRENT CONTRACTS

Vok package	Basin	Nº of AREAS	Nº of families	Contractor
1	Guarapiranga	1	3.282	Consórcio Villanova / Construcap
2	Guarapiranga	17	3.791	EIT Engenharia
3	Guarapiranga	13	12.367	Consórcio Camargo Corrêa / Planova
4	Guarapiranga	13	4.220	Galvão engenhria
Su	Subtotal 1		23.660	
5	Billings	8	7.238	Consórcio Carioca / Passarelli
6	Billings	4	3.983	Consórcio Gomes Lourenço / FM Rodrigues
7	Billings	6	8.786	Consórcio Construbase / Engeform
8	Billings	2	4.957	Consórcio OAS / Via
Su	btotal 2	20	24.964	
7	TOTAL	64	48.624	

## PROGRAMA MANANCIAIS – Phase 3 Status

PHASE 3 - Overview	TOTAL		GUARAPIRANGA		BILLINGS	
	TOTAL					
	nº of areas	nº of fam.	nº of areas	nº of fam.	nº of areas	nº of fam.
Design + construction works + resettlement	10	18.568	6	7.909	4	10.659
Design + construction works	2	5.097	1	1.000	1	4.097
Design + resettlement	7	9.000	6	7.632	1	1.368
Design only	20	6.279	13	2.680	7	3.599
Resettlement only	3	3.148	2	1.443	1	1.705
No action launched	21	6.532	15	2.996	6	3.536
TOTAL	63	48.624	43	23.660	20	24.964

## **Mananciais**Additional actions

### **Landholding regularization**

- land tenure situation analysis at 28 areas / ca. 57.960 families.
- urban conditions analysis at 7 areas / ca. 1.121families.
- elaboration of Term of Reference for landhold regularization technical support services
- map bases overlay (land structure X Programa Mananciais' intervention areas).

	AREAS Landhold		Landhold	Environmental	Areas with court decisions	
Program stage	Nº of areas	Nº of families	regularization launched	permits	demanding regularization	
PHASE 2	26	55.917	26	8	05	
PHASE 3	02	2.043	02	-	02	
TOTAL	28	57.960	28	8	07	

### **Social Work**

- Elaboration and execution of Social Work Plan for all intervention areas
- follow-up with beneficiary families (dwellers at upgrading communities, resettled and receiving housing money help) before, during and after construction works.





