City Planning and Transit Oriented Development in Japan

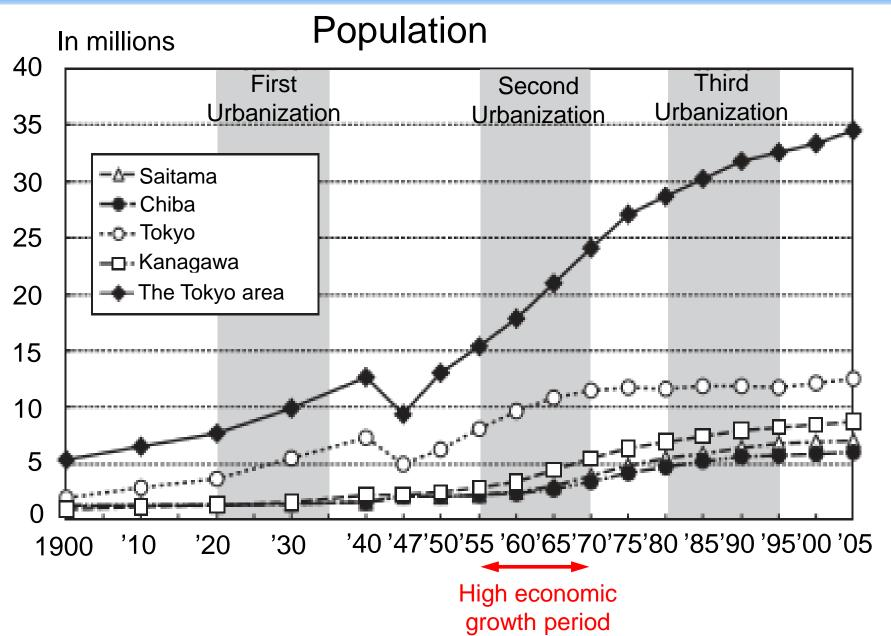
Kengo Ochi

City Planning Information and Survey Office, City Planning Division, City Bureau, MLIT



Growth of the Tokyo metropolitan area





Legislative System of City Planning



Outline of City Planning Law(1968~)



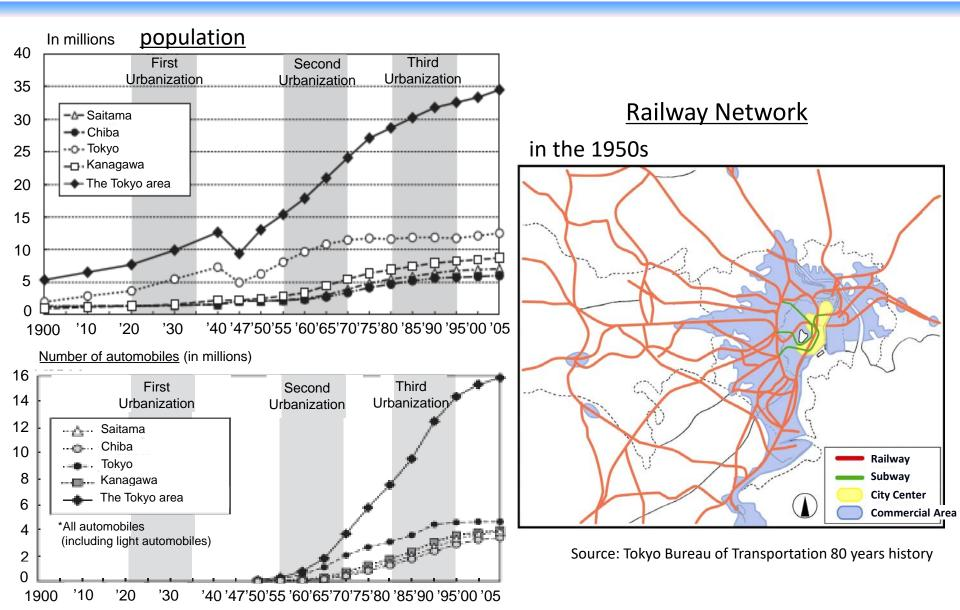
District Plans

Image of Land-Use Control





Urbanization and Transportation of Tokyo metropolitan area



Source: Population Census "Historical Statistics of Japan" Automobile Inspection & Registration Information Association)

Transit Oriented Development: TOD



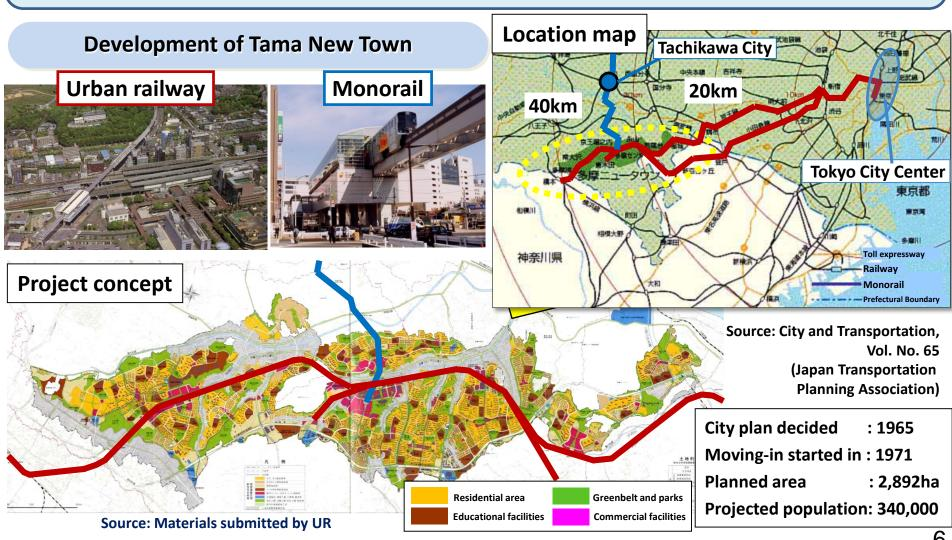
The Plan for National Capital Region Development to control sprawl of the city and urban development. Integrated plan to develop urban railway and new town in wide area. Kashiwa no Ha **Omiya Urawa** Chiba N' **Narita** Seibu Yurakucho airport Toyo high-speed Tachikawa Tama Monoi Shinjuku Hachioji Tama NT Chiba **Kaihin NT** Odakyu Talea line **Keisei Chihara** Haneda Kohoku NT airport line Tama Den-en Toshi Legend Kawasaki Yokohama Blue Planned Rail **CBD Major City** toshi line Line **Sub Center** Yokohama **New Town** Railway Line (NT) (JR) Major new town plan and railway plan in Metropolitan Area Railway Line

(Private)

Example of TOD: Tama New Town

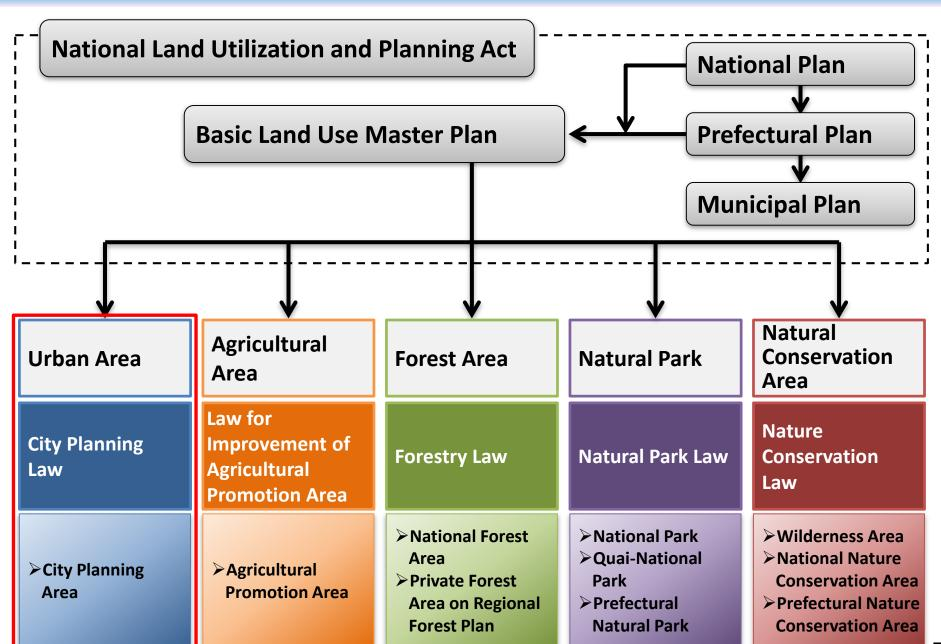


- OUrban development by public government.
- ONew construction of two radial private railways with direct connection to central Tokyo
- ONew construction of a loop of Tama Intercity Monorail with connection to Tachikawa City



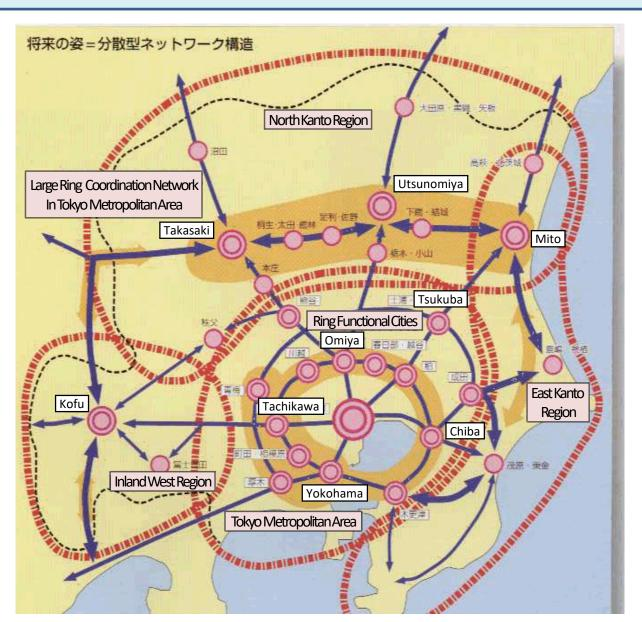
(Reference) National Land Use Planning System





(Reference) Plan for National Capital Region Development

-Polycentric regional structure with urban transportation network



[Reference] Example of TOD (Futako Tamagawa Rise, Tokyo)

- Transit Oriented Development centering on the intersection of two railway lines
- Large scale development (11 ha) of commercial, office, residential complex on unutilized land
- Designed to serve as a regional hub for bus network with the development of station square.
- Realized eco-friendly town through efficient energy use in infrastructure and buildings, utilization of rich natural environment along the river. (Awarded world's first LEED* Gold in the "Town Planning Section" in 2015)
 - *LEED: Environmental performance assessment index under the control of the U.S. Green Building Council aiming at the dissemination of sustainable buildings.

