
Approaches and Results on the Development of Agriculture Insurance in LAC

Agriculture Probable Maximum Loss Estimation System for the Climate Risks in the Insurance Sector



Luis Alvarez M. Washington, D.C. , February 14, 2013 LATIN AMERICA AND THE CARIBBEAN REGION AGRICULTURE AND RURAL DEVELOPMENT TEAM THE WORLD BANK





Agenda



- 1. Project objectives
- 2. Capital requirement regulation
- 3. The model in the regulation
- 4. Model description
- 5. Time horizon, costs and participants
- 6. Project status and next steps





Project Objectives



The project comprises the development of:

- A methodological study on the probable maximum loss (PML) and mean annual loss or pure premium (PP) estimations for the agriculture insurance in Mexico, based on climate characteristics for different crops and irrigation types.
- A simplified model to estimate PML and PP for livestock insurance.
- A computer system that can be used by the Mexican insurance companies to estimate these parameters for their portfolios.
- A proposal of the regulatory framework for the agriculture and livestock insurance, similar to what we have for Earthquake or Hydrometeorological perils.



Capital Requirement, Insurance Regulation



Current:

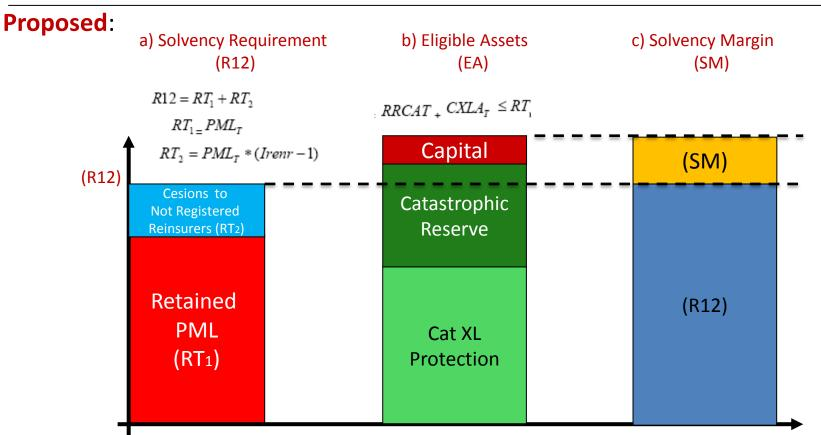
Max (R5(a) , R5(b)) * Registered reinsurers index

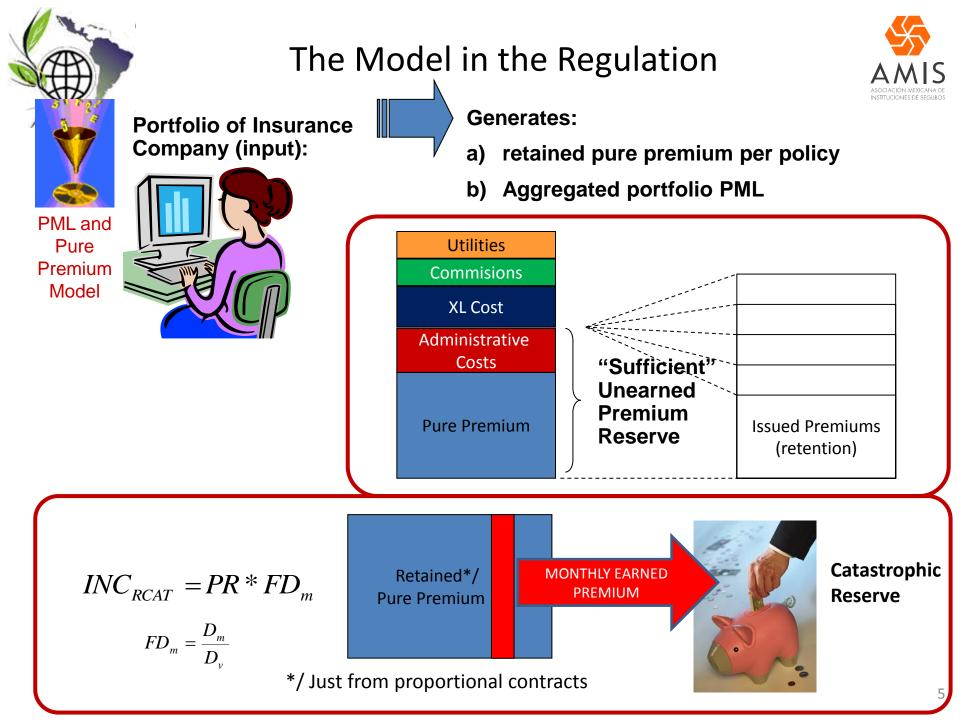
+ 50.23% * (Reinsurance premiums)* (1-quality of reinsurers)*Concentration index

where:

R5(a) = 50.23% of last 12 months Retained Premiums issued.

R5(b) = 72.86% of last 36 months Net Claims.









The model -in general terms- consists of:

- Crops classification and regionalization using:
 - Quality of soil and climate
 - The geographical areas where it is grown
 - Irrigation type (seasonal or with formal irrigation systems)
 - Plant and harvest cycle (spring-summer, autumn-winter, annual, biannual or perennial).
- Stochastic climate simulation.
- Crop performance estimation using EPIC (Erosion Productivity Impact Calculator)*/.
- Calibration of the main crops growth performance with observed information from SAGARPA (Mexican agricultural ministry).
- */ Developed by Dr. Williams from Texas University A&M (TAMU) in collaboration with researchers from the Agricultural Research Service (ARS) from the Unite States Department of Agriculture (USDA). This model was developed to simulate edaphic processes (erosion and water runoff to understand their effects on agricultural productivity and performance on homogenous climatic, soil and irrigation techniques.





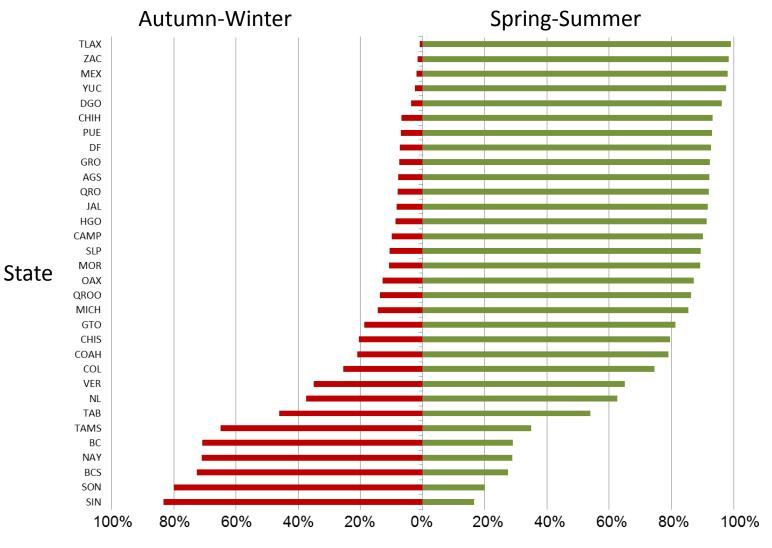
The methodology is based on:

- Obtaining a crop performance probability distribution for each zone-cropirrigation type-cycle, for crops representing 95% or the insurers portfolios.
- Estimating distribution functions parameters for the rest 5% crops of the portfolio (there is not sufficient statistical information to calibrate each of these crops).
- Obtaining a joint performance distribution for all the variables on each zone-crop-irrigation type-cycle.
- Assigning for each policy on the portfolio an output/performance distribution and using the output insured, sum insured and area insured produce a multivariate claims distribution for the set of zones insured.
- Producing a claims distribution function for the whole portfolio taking each policy distributions in order to estimate the PML.





Production outputs for Mexico were simulated using EPIC.



% of Agricultural Land Sown





The climate was correlated in accordance to homogeneous agro-climatic regions

Agro-climatic Regions

- Northwest: Baja California, Baja California
 Sur, Sonora y Sinaloa
- Central-North-Centro: Chihuahua, Nuevo León, Durango, Zacatecas, Aguascalientes y San Luis Potosí
- Northeast: Coahuila y Tamaulipas
- Golfo-Centro: Veracruz
- Center: Distrito Federal, Morelos, Estado de México, Puebla, Tlaxcala, Hidalgo, Queretaro y Guanajuato
- West: Jalisco, Nayarit, Colima y Michoacán
- South Pacífic Oaxaca y Guerrero
- Southeast: Tabasco y Chiapas
- Yucatán Peninsula : Campeche, Qunintana Roo y Yucatán

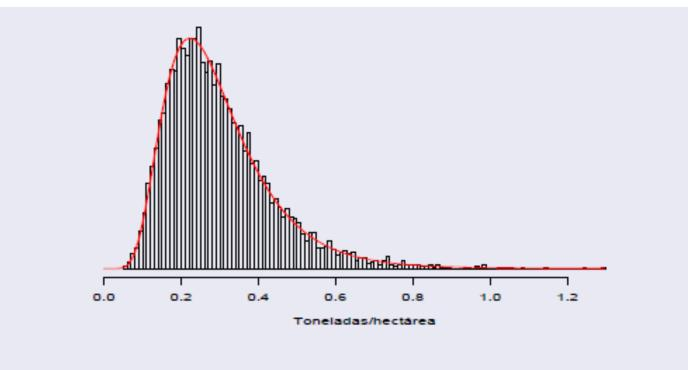






• Production outputs are estimated for each zone-crop-irrigation type-cycle:

Corn in Zacatecas



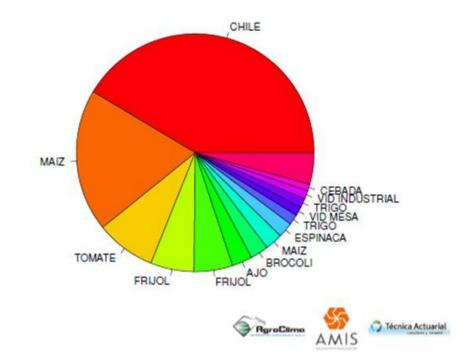




• Crops representing 95% of the portfolio are simulated for each zone:

Zacatecas Crop Distribution for an Insurance Company

| Ejemplo: Zacatecas | | |
|--------------------|-----------|---------------|
| Cultivo | Modalidad | Participación |
| chile | riego | 41.43 % |
| maíz | riego | 19.37 % |
| tomate | riego | 8.12 % |
| frijol | temporal | 5.91 % |
| frijol | riego | 5.26 % |
| ajo | riego | 2.77 % |
| brocoli | riego | 2.46 % |
| maíz | temporal | 2.39 % |
| espinaca | riego | 2.07 % |
| trigo | riego | 1.41 % |
| vid mesa | riego | 1.24 % |
| trigo | temporal | 1.22 % |
| vid industrial | riego | 1.16 % |
| cebada | temporal | 0.92 % |
| | | |

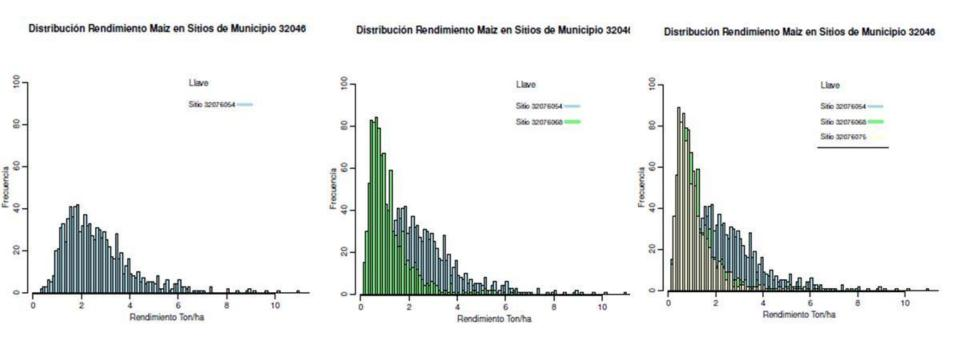






Production outputs vary from zone to zone

Corn Production Output in Three Municipalities





Adjustments in Production outputs had to be implemented for some crops due to different behaviors between soils and climate in United States and Mexico.

0.0 Probabilidad Acumulada 0.6 0.4 0.2 0.0 **Rendimientos Ton/Ha** 5 6 0 1 2 3 Sagarpa EPIC **EPIC Ajustado** 2.5 2.0

3.5-

3.0

2.5.

2.0

1.5

1.0

0.5

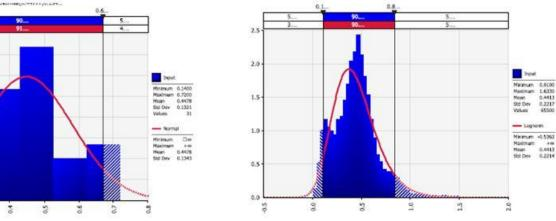
0.0

0.1

3

3

Wheat Quartile Production Output Comparison



0.4413

0.2217

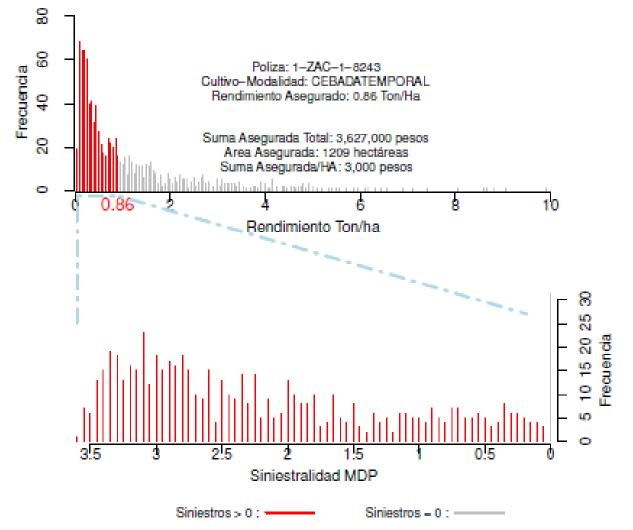
65500





• All outcomes lower than the *insured output* are considered claims (red bars).

Barley Production Output in a Certain Municipality

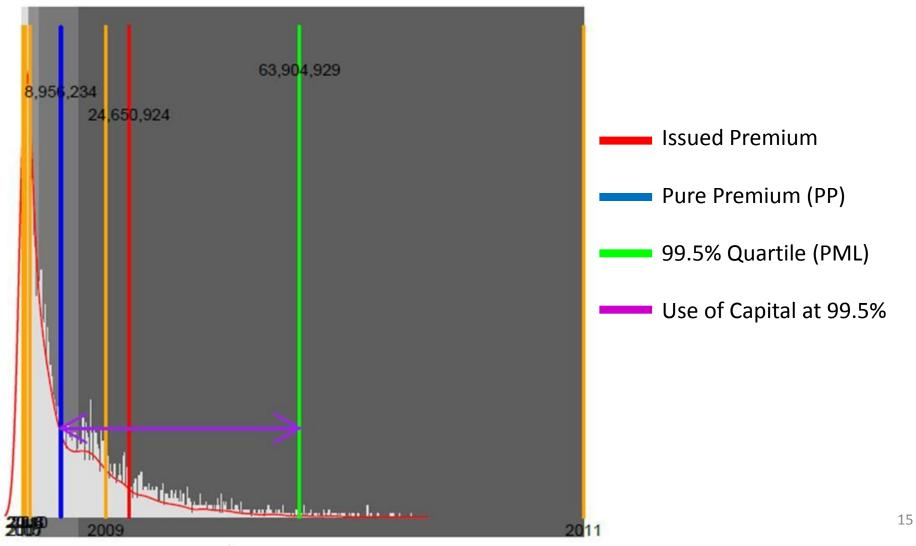






Probable Maximum Loss (PML) and Pure Premium (PP) estimation.

Bean Production Output for Zacatecas Spring Summer (No Irrigation System)

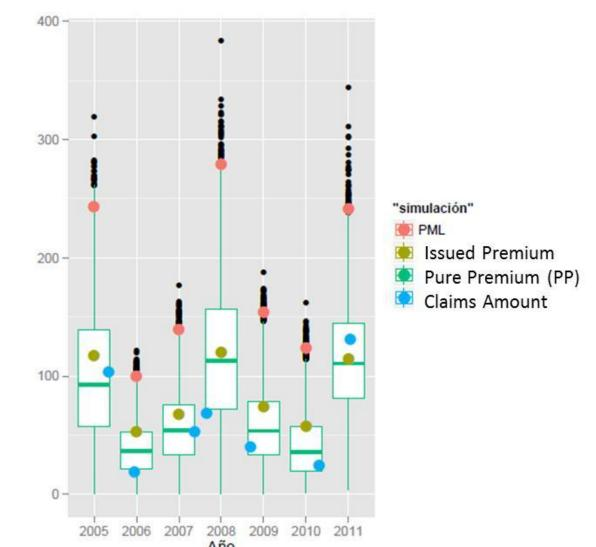


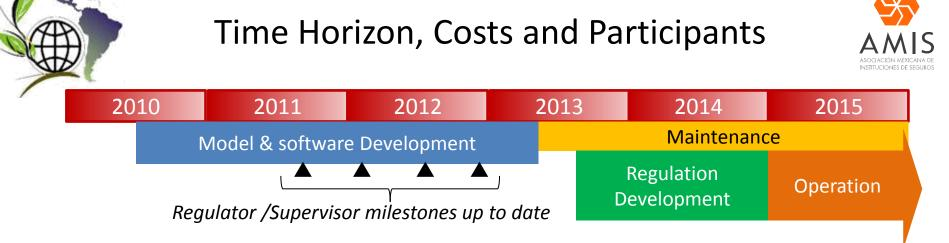




Backtesting.

Claims Amount (in millions of pesos per annum)





• Total cost of the project in round figures is \$420,000 dollars. World Bank financed \$105,000 dollars (25%) in three years */. The rest is been paid by the three local private companies (Proagro, General de Seguros and Mapfre).

*/ World Bank participation: \$31,000 in 2010, \$34,000 in 2011, and \$40,000 in 2012.







The project has been presented to the Supervisor in four different moments and suggestions from them have been considered.

Next Steps:

- To Incorporate deterministic possible scenarios given by the Supervisor (that have never happened). Stress the model beyond historic climate known scenarios.
- To make simulations and adjustments for the non privately own insurance company (Agroasemex).
- To review the livestock information to define a model for this type of insurance.
- To complete the user friendly computer system.





